City of Rock Falls

603 W. 10th Street Rock Falls, IL 61071-2854

Mayor William B. Wescott 815-380-5333

City Administrator Robbin Blackert 815-564-1366



City Clerk 815-622-1100 Ext. 4

City Treasurer Kay Abner 815-622-1100

Rock Falls City Council Agenda

November 17, 2020 6:30 p.m.

Governor Pritzker's Executive Orders No. 2020-07 and No. 2020-18, suspends the in-person attendance requirement for members of the public body and allows for remote participation. In light of the current COVID-19 public health emergency and the prohibition of public gatherings of 10 or more, the City Council has chosen to conduct the City Council Meeting remotely.

If you would like to listen to the meeting, please go to <u>https://zoom.us/j/96938031891</u>, webinar passcode is 123456.

To submit questions or comments for the Audience Request portion of the meeting: Submit your questions to <u>meeting@rockfalls61071.com</u> prior to November 17, 2020 at 3:00 p.m. and your questions and/or comments, if appropriate, will be read during the meeting and addressed at that time.

Call to Order at 6:30 p.m.

Roll Call

Audience Requests

Community Affairs

Bethany Bland, President/CEO, Rock Falls Chamber of Commerce

Consent Agenda

- 1. Approval of the Minutes of the November 3, 2020 Regular Council Meeting
- 2. Approval of bills as presented

Ordinances 1st Reading:

- 1. Ordinance 2020-2510 Tax Levy for the Fiscal Year beginning May 1, 2020 and ending April 30, 2021
- Ordinance 2020-2511 Abating the Tax Heretofore Levied for the Year 2020 to Pay Debt Service on \$5,300,000 General Obligation Bonds (Alternate Revenue Sources), Series 2017

- 3. Ordinance 2020-2512 Abating the Tax Heretofore Levied for the Year 2020 to Pay Debt Service on \$2,115,000 General Obligation Bonds (Alternate Revenue Sources), Series 2016
- 4. Ordinance 2020-2513 Abating the Tax Heretofore Levied for the Year 2020 to Pay Debt Service on \$9,200,000 General Obligation Bonds (Electric System Alternate Revenue Source), Series 2018A
- 5. Ordinance 2020-2514 Abating the Tax Heretofore Levied for the Year 2020 to Pay Debt Service on \$1,200,000 General Obligation Bonds (Waterworks System Alternate Revenue Source), Series 2018B
- 6. Ordinance 2020-2515 Abating the Tax Heretofore Levied for the Year 2020 to Pay Debt Service on \$1,200,000 General Obligation Bonds (Sewerage System Alternate Revenue Source), Series 2018C

Ordinances 2nd Reading and Adoption:

- Ordinance 2020-2503 Amending Chapter 18, Article IV, Section 18-86 of the Rock Falls Municipal Code Removing One-Way Street Designation of Alley Between E. 5th Street and Dixon Avenue
- Ordinance 2020-2504 Amending Chapter 18, Article VI, Section 18-152 of the Rock Falls Municipal Code Removing No Parking Designation Along Southerly Portions of East 2nd Street
- 3. Ordinance 2020-2505 Amending Chapter 16, Article V Authorizing the Delivery and Carry Out of Alcohol by Licensed Establishments
- 4. Ordinance 2020-2506 Approving Grant of Utility Easements to Commonwealth Edison
- Ordinance 2020-2507 Authorizing the Publication of Notice of the Invitation to Bid for the Sale of Real Property 710 ½ Avenue A, Rock Falls, IL 61071 PIN # 11-27-310-015
- Ordinance 2020-2508 Authorizing the Publication of Notice of the Invitation to Bid for the Sale of Real Property 1015 9th Avenue, Rock Falls, IL 61071 PIN # 11-33-128-008
- Ordinance 2020-2509 Authorizing the Publication of Notice of the Invitation to Bid for the Sale of Real Property 614 3rd Avenue, Rock Falls, IL 61071 PIN # 11-28-436-020

City Administrator Robbin Blackert

Information/Correspondence

James Reese, City Attorney Brian Frickenstein, City Engineer

Department Heads

Alderman Reports/Committee Chairman Requests

<u>Ward 1</u>

Alderman Bill Wangelin Alderman Gabriella Palmer – Finance/Insurance/Investment Committee Chairman

<u>Ward 2</u>

Alderman Brian Snow – Building Code Committee Chairman Alderman Casey Babel

Ward 3

Alderman Jim Schuneman – Utility Committee Chairman/Tourism Committee Chairman Alderman Rod Kleckler – Public Works/Public Property Committee Chairman

Ward 4

Alderman Lee Folsom – Police/Fire Committee Chairman Alderman Violet Sobottka – Ordinance/License/Personnel/Safety Committee Chairman

Mayor's Report

Adjournment

Next City Council meeting - December 1, 2020 at 6:30 p.m.

Posted: November 13, 2020 Michelle Conklin, Deputy City Clerk

The City of Rock Falls is subject to the requirements of the Americans with Disabilities Act of 1990. Individuals with Disabilities who plan to attend this meeting and who require certain accommodations in order to allow them to observe and/or participate in the meeting, or who have questions regarding the accessibility of the meeting or the facilities, are requested to contact Mark Searing, ADA Coordinator, at 1-815-622-1108 promptly to allow the City of Rock Falls to make reasonable accommodations within 48 hours of the scheduled meeting.

REGULAR MEETING MINUTES OF THE MAYOR AND ALDERMEN OF THE CITY OF ROCK FALLS

November 3, 2020

The regular meeting of the Mayor and City Council of Rock Falls, Illinois was held electronically (via Zoom) due to the COVID-19 Pandemic and Region 1 being placed into Tier 2 Enhanced Mitigation Measures. The meeting was called to order at 6:30 p.m. November 3, 2020 by Mayor Wescott.

Deputy City Clerk Michelle Conklin called the roll. A quorum was present including Mayor Wescott, Aldermen Palmer, Wangelin, Babel, Schuneman, Kleckler and Sobottka. Alderman Snow and Folsom being absent. In addition, Attorney Matt Cole, Attorney James Reese and City Administrator Robbin Blackert were present.

Consent Agenda items 1 through 3 were read aloud by Deputy City Clerk Michelle Conklin.

- 1. Approval of the Minutes of the October 20, 2020 Regular City Council Meeting
- 2. Approval of bills as presented

3. Proclamation – Proclaiming Saturday, November 28, 2020 as Small Business Saturday A motion was made by Alderman Schuneman and second by Alderman Wangelin to approve Consent Agenda items 1 through 3.

Vote 5 aye, motion carried.

A motion was made by Alderman Wangelin and second by Alderman Sobottka to approve first reading of Ordinances:

- Ordinance 2020-2503 Amending Chapter 18, Article IV, Section 18-86 of the Rock Falls Municipal Code Removing One-Way Street Designation of Alley Between E. 5tgh Street and Dixon Avenue
- Ordinance 2020-2504 Amending Chapter 18, Article VI, Section 18-152 of the Rock Falls Municipal Code Removing No Parking Designation Along Southerly Portions of East 2nd Street

Viva Voce Vote, motion carried. (5 aye)

Alderman Snow joined the meeting at 6:37 p.m.

A motion was made by Alderman Schuneman and second by Alderman Sobottka to approve first reading of Ordinance 2020-2505 – Amending Chapter 16, Article V, Authorizing the Delivery and Carry Out of Mixed Drinks by Licensed Establishments.

Viva Voce Vote, 4 aye, 1 nay (Kleckler), 1 abstention (Snow), Mayor Wescott voted aye, motion carried.

A motion was made by Alderman Sobottka and second by Alderman Palmer to approve Ordinance 2020-2502 – Amending Chapter 6, Article III, Division 4 of the Rock Falls Municipal Code Relating to Maintenance and Repair to the Exterior of Buildings and Structures Located Within the City's Uptown Business Area.

Vote 6 aye, motion carried.

A motion was made by Alderman Palmer and second by Alderman Schuneman to approve the City of Rock Falls' Fiscal Year 2020 Audit (May 1, 2019 through April 30, 2020) **Vote 6 aye, motion carried.** A motion was made by Alderman Wangelin and second by Alderman Snow to approve Roger Hofmann's intent to Renew the Cash Farm Lease dated July 14, 2020 for 10 acres of farm land east of the City Sewer Plant. Extension to be March 1, 2021 to February 28, 2022. **Vote 6 aye, motion carried.**

A motion was made by Alderman Palmer and second by Alderman Wangelin to approve the Utility Office Write-Off's for July 2020 through September 2020. **Vote 6 aye, motion carried.**

A motion was made by Alderman Schuneman and second by Alderman Snow to approve a Pow-R-Guard 6 year Maintenance Agreement with Altorfer Power Systems, 4712 Buckeye Street, Davenport IA 52802 in the amount of \$1,725.00 annually. **Vote 6 aye, motion carried.**

A motion was made by Alderman Schuneman and second by Alderman Snow to approve the Wastewater Department to purchase a Caterpillar Backhoe from Altorfer, 2809 W Rock Falls Road, Rock Falls IL (with consideration of local vendor policy) in the amount of \$97,257.00 with 84 month financing at 0% interest.

Vote 6 aye, motion carried.

A motion was made by Alderman Schuneman and second by Alderman Palmer to approve the Service Agreement with Cloudpoint, 1407 West Front Street, Roanoke, IL 61561 for 3 years at a monthly cost of \$5,950.00.

Vote 6 aye, motion carried.

A motion was made by Alderman Schuneman and second by Alderman Snow to accept the low bid and approve the Electric Department to purchase a Vacuum Excavation Potholing System from Vermeer Midwest, 1801 179th St N, East Moline, IL 61244 in the amount, after trade-in, of \$55,000.00.

Vote 6 aye, motion carried.

A motion was made by Alderman Schuneman and second by Alderman Wangelin to approve a 5 year lease agreement with the Illinois Department of Natural Resources, Agreement No. 3092, for the watermain under the canal at Dixon Avenue for a total cost of \$1,200.00 **Vote 6 aye, motion carried.**

A motion was made by Alderman Schuneman and second by Alderman Snow to approve a 5 year lease agreement with the Illinois Department of Natural Resources, Agreement No. 3090, for the storm sewer at East 7th Street and Avenue E to the Canal for a total cost of \$1,150.00 **Vote 6 aye, motion carried.**

A motion was made by Alderman Sobottka and second by Alderman Snow to approve the hiring of Bailee Rosalez for the Apprentice Lineman position in the Electric Department. Vote 6 aye, motion carried.

A motion was made by Alderman Sobottka and second by Alderman Snow to approve the hiring of Isaiah Venema for the Water Department Laborer in the Water Department. Vote 6 aye, motion carried.

A motion was made by Alderman Snow and second by Alderman Sobottka to Adjourn. **Viva Voce Vote**, motion carried. (7:07 p.m.)

Conchelle Conklin <u>Michelle K. Conklin, Deputy City Clerk</u>

CITY OF ROCK FALLS

Rock Falls, Illinois 11/17/2020

To the Mayor and City Council of the City of Rock Falls, Your Committee on Finance would respectfully report that they have examined the following bills presented against the City, and have found the same correct and would recommend the payment of the various amounts to the several claimants as follows:

Tourism		1749.67
General Fund		316942.42
Building Code Demolition Fund		172.00
Industrial Development Fund		110.00
TIF-Downtown Redevelopment		355.20
Electric		409253.41
Fiber Optic Broadband	Taxable	3073.84
Sewer		75181.34
Water		35266.31
Garbage Fund		55.00
Customer Service Center		5264.23
Motor Fuel Tax Fund		6287.4
Customer Utility Deposit		\$371.43
		\$854,082.25

Alderman Kleckler Alderman Wangelin Alderman Palmer

CITY OF ROCK FALLS

ID: AP443000.WOW

DEPARTMENT SUMMARY REPORT

PAGE: 1

VENDOR #		PAID THIS FISCAL YEAR	AMOUN'T DUE
TOURISM			
05	TOURISM		
2528	LAMAR ADVERTISING COMPAN	•	
2796	U.S. CELLULAR	2,494.51	77.51
5032	COMCAST	2,669.61	5.82
5178 T0005112	COMCAST BUSINESS	4,501.09	19.83
10005112	IPWMAN		100.00
	TO	JRISM	1,738.16
GENERAL FU			
01	ADMINISTRATION		
1472	WARD, MURRAY, PACE & JO	HNSON 57,882.80	3,630.00
2322	ILLINOIS MUNICIPAL LEAG	JE	1,000.00
4331	CIRCUIT CLERK OF LEE CO	JNTY 2,600.00	75.00
4392	WILLIAM B WESCOTT	505.65	40.00
5032	COMCAST	2,669.61	5,82
5178	COMCAST BUSINESS	4,501.09	19.83
753	ROCK FALLS CHAMBER OF C	OMMERCE 4,500.00	500.00
	ADI	MINISTRATION	5,270.65
02	CITY ADMINISTRATOR		
4972	ROBBIN BLACKERT	600.00	100.00
5032	COMCAST	2,669.61	2.91
5178	COMCAST BUSINESS	4,501.09	19.83
	CI	TY ADMINISTRATOR	122.74
03	PLANNING/ZONING		
1472	WARD, MURRAY, PACE & JO	HNSON 57,882.80	55.00
	PL	ANNING/ZONING	55.00
04	BUILDING		
2797	MARK SEARING		40.00
5032	COMCAST	240.00 2,669.61	40.00
5178	COMCAST BUSINESS	4,501.09	39.71
	BU	ILDING	91.34

CITY OF ROCK FALLS DEPARTMENT SUMMARY REPORT

ID: AP443000.WOW

VENDOR #	NAME	PAID THIS FISCAL YEAR	
GENERAL FUN			
05	CITY CLERK'S OFFICE		
5032	COMCAST	2,669.61	11.63
5178	COMCAST BUSINESS	4,501.09	39.69
795	SBM BUSINESS EQUIPMENT CENTER	6,491.25	221.91
	CITY CLERK'S	OFFICE	273.23
06	POLICE		
1472	WARD, MURRAY, PACE & JOHNSON	57,882.80	220.00
1853	MOORE TIRES INC.	5,565.80	21,45
295	PAM ERBY	600.00	50.00
5032	COMCAST	2,669.61	90.05
5178	COMCAST BUSINESS	4,501.09	79,33
5208	KALEEL'S	·	448.00
662	RAY O'HERRON CO., INC.	251.64	95.04
	POLICE		1,003.87
10	STREET		
194	GRUMMERT'S HARDWARE - R.F.	3,535.49	65.21
2451	MENARDS	2,357.77	152.30
332		864.46	256.95
34	ALTORFER INC.	815,286.18	65.94
4207	O'REILLY AUTOMOTIVE INC	2,063.62	174.85
4853	MONROE TRUCK EQUIPMENT, INC.		4,655.43
5032	COMCAST	2,669.61 4,501.09	5.82
5178	COMCAST BUSINESS	4,501.09	19.83
55	ARAMARK UNIFORM SERVICES, INC.	5,220.02	186.06
631	MURRAY & SONS EXCAVATING, INC	158,685.10	5,691.60
T0005346	ESSENCE CHEMICAL COMPANY	4,391.52	1,093.22
	STREET		12,367.21
12	PUBLIC PROPERTY		
364	GRUMMERTS HARDWARE - STERLING	459.17	44.09
4447	FRANK'S SMALL ENGINE REPAIR	85.24	34.75
4640	TERRACON CONSULTANTS	2,090.00	4,226.44
4651	MOST PLUMBING & MECHANICAL LLC	6,687.25	133.00
	PUBLIC PROPER	ТҮ	4,438.28

VENDOR #	NAME		AMOUNT DUE
GENERAL FUN			
13	FIRE		
295 350 423 4385 5032 5178 825	DINGES FIRE COMPANY COMCAST COMCAST BUSINESS ILLINOIS SECRETARY OF STATE	600.00 6,395.94 5,973.60 2,897.17 2,669.61 4,501.09 151.00	50.00 242.95 69.36 2,400.71 20.36 59.50 150.00
10003288	DIXON PROP SHOP	82.00	118.95
	FIRE		3,331.83
12	DE DEMOLITION FUND BUILDING CODE DEMOLITION FUNI WHITESIDE COUNTY RECORDER	732.50	172.00
1027	WHITHEFPE COONTL KECONER	/32.50	172.00
INDUSTRIAL	BUILDING DEVELOPMENT FUND	GODE DEMOLITION FUND	172.00
14	INDUSTRIAL DEVELOPMENT		
1472	WARD, MURRAY, PACE & JOHNSON	57,882.80	110.00
	INDUSTRI	AL DEVELOPMENT	110.00
TIF - DOWNT 19	OWN REDEVELOPMENT DOWNTOWN REDEVELOPMENT		
5229	RECON LAWN & LANDSCAPE	710.40	355.20
	DOWNTOWN	I REDEVELOPMENT	355.20
ELECTRIC FU 20	ND OPERATION & MAINTENANCE		
1224 1472 1493 1527	AIRGAS USA LLC WARD, MURRAY, PACE & JOHNSON WILLIAM & MARY COMPUTER CENTE RESCO	1,848.06 57,882.80 2,126.50 77,655.32	92.82 770.00 19,846.90 14,170.00

ID: AP443000.WOW

INVOICES DUE ON/BEFORE 11/06/2020

VENDOR #		PAID THIS FISCAL YEAR	AMOUNT DUE
ELECTRIC FU			form and peer here. Sont one peer new laws form peer and one had beer beer
	OPERATION & MAINTENANCE		
194	GRUMMERT'S HARDWARE - R.F.	3,535.49	10.32
34	ALTORFER INC.	815,286.18	
4215	POWER LINE SUPPLY	35,617.43	390.00
439	IMEA	1,900.00	500.00
	FLETCHER-REINHARDT CO	11,157.14	460.25
	CLOUDPOINT GEOSPATIAL		2,433.34
	USIC LOCATING SERVICES LLC	4,004.15	436.92
5032		2,669.61	
	COMCAST BUSINESS	4,501.09	
	RITZ SAFETY LLC	7,501.75	1,767.19
T0005245	MICHAEL KOBBEMAN		140.00
	OPERATION	& MAINTENANCE	44,052.14
SEWER FUND			
38	OPERATION & MAINTENANCE		
111	BONNELL REPAIR & TOWING, INC.		122.76
1279		2,395.70	147.86
1472		57,882.80	
1853		5,565.80	
	GRUMMERT'S HARDWARE - R.F.	3,535.49	
34	ALTORFER INC.		3,317.90
4014	IL DEPT OF NATURAL RESOURCES	550.00	
4027	WHITESIDE COUNTY RECORDER	732.50	
4684 4995	SCHMITT PLUMBING & HEATING INC	•	6,212.50
4995 5032	CLOUDPOINT GEOSPATIAL COMCAST	45,070.15	
5139	SUBURBAN LABORATORIES, INC.	2,669.61	20.36
	COMCAST BUSINESS	510.00	1,100.00
5170	COMCAST BUSINESS	4,501.09	19.83
	OPERATION	& MAINTENANCE	15,562.08
WATER FUND			
40	WATER		
5201	UTILITY EQUIPMENT COMPANY	6,700.00	13,900.00
	WATER		13,900.00

48 OPERATION & MAINTENANCE

CITY OF ROCK FALLS DEPARTMENT SUMMARY REPORT

VENDOR #	NAME		PAID THIS FISCAL YEAR	AMOUNT DUE
WATER FUND				
48	OPERATION & MAINTENAN	CE		
1472	WARD, MURRAY, PACE &	JOHNSON	57,882.80	220.00
2796			2,494.51	
2847	PDC LABORATORIES, INC	•	3,096.50	
4014	IL DEPT OF NATURAL RE			1,200.00
4027	WHITESIDE COUNTY RECO		732.50	
4361	FERGUSON WATERWORKS #		51,695.07	
4707	KIMBALL MIDWEST		1,374.59	
4995	CLOUDPOINT GEOSPATIAL		-	2,433.33
5032	COMCAST		2,669.61	
5176	DIRECT IN SUPPLY		368.72	87.70
5178	COMCACT BUILTNEED		4 501 00	10 93
631	MURRAY & SONS EXCAVAT B & D SUPPLY CO.		150 605 10	500.00
67	B C D CUDDIV CO	TNG, TNC	150,005,10	125.25
07	B & D SUPPLI CO.		297.48	125.25
		OPERATION	1 & MAINTENANCE	6,337.75
GARBAGE FUN	ID			
	GARBAGE			
1472	WARD, MURRAY, PACE &	JOHNSON	57,882.80	55.00
		GARBAGE		55.00
	RVICE CENTER CUSTOMER SERVICE CENT	ER		
5032	COMCAST		2,669,61	20.36
	COMCAST BUSINESS		4,501.09	
	ROCK FALLS POSTMASTER			3,500.00
	PINNEY PRINTING CO	•	9,686.47	1,529.00
, , , _			<i>y</i> ,000.47	1,040.00
		CUSTOMER	SERVICE CENTER	5,089.07
MOTOR FUEL 65	TAX FUND MOTOR FUEL TAX			
5048	CIVIL MATERIALS		1,000.00	6,287.40
			1 T T T T T T T T T T T T T T T T T T T	
		MOTOR FUE	L TAX	6,287.40

.

INVOICES DUE ON/BEFORE 11/06/2020

VENDOR #	NAME	PAID FISCAL	THIS YEAR AMO	OUNT DUE
CUSTOMER UT	ILITY DEPOSITS			
75	CUSTOMER UTILITY DEPOSITS			
T0002843	SELECT EMPLOYEE CREDIT UNION			81.84
T0005390	SHANE EDWARDS			5.03
	CUSTOMER	UTILITY DEPOSIT	5	86.87

TOTAL ALL DEPARTMENTS 120,699.82

CITY OF ROCK FALLS DEPARTMENT SUMMARY REPORT

ID: AP443000.WOW

PAGE: 1

VENDOR #	NAME	PAID THIS FISCAL YEAR	
TOURISM 05	TOURISM		
1289 689	CITY OF ROCK FALLS UTILITIES PITNEY BOWES GLOBAL	274,811.00 3,961.56	9.15 2.36
	TOURISM		11.51
GENERAL FU 01	ND ADMINISTRATION		
1289 689 795	CITY OF ROCK FALLS UTILITIES PITNEY BOWES GLOBAL SBM BUSINESS EQUIPMENT CENTER	274,811.00 3,961.56 6,713.16	9.15 0.89 14.50
	ADMINISTRATIO	N	24.54
02	CITY ADMINISTRATOR		
1289 689 795	PITNEY BOWES GLOBAL SBM BUSINESS EQUIPMENT CENTER	274,811.00 3,961.56 6,713.16	4.57 1.45 14.50
	CITY ADMINIST	RATOR	20.52
03	PLANNING/ZONING		
689	PITNEY BOWES GLOBAL	3,961.56	59.61
	PLANNING/ZONI	NG	59.61
04	BUILDING		
1289 1853 689	CITY OF ROCK FALLS UTILITIES MOORE TIRES INC. PITNEY BOWES GLOBAL	274,811.00 5,616.66 3,961.56	18.30 24.29 11.20
	BUILDING		53.79
05	CITY CLERK'S OFFICE		
1289	CITY OF ROCK FALLS UTILITIES	274,811.00	18.30

INVOICES DUE ON/BEFORE 11/13/2020

VENDOR #	NAME	PAID THIS FISCAL YEAR	AMOUNT DUE
GENERAL FUN	D		
05	CITY CLERK'S OFFICE		
689	PITNEY BOWES GLOBAL	3,961.56	87.89
	CITY CLERK'S	OFFICE	106.19
06	POLICE		
1289	CITY OF ROCK FALLS UTILITIES	274,811.00	1,014.54
1499	ILLINOIS ASSOCIATION OF	95.00	150.00
1853	MOORE TIRES INC.	5,616.66	195.60
364	GRUMMERTS HARDWARE - STERLING	503.26	88.18
4508	LEXISNEXIS RISK SOLUTIONS	210.50	30.00
4572	CHARLES SCHWAB & CO INC		217,361.78
5096	TREASURER, STATE OF ILLINOIS	90.00	5.00
5097	ILLINOIS STATE POLICE	540.00	30.00
5098	ILLINOIS OFFICE OF THE	540.00	30.00
5277	PAPER RECOVERY SERVICE CORP	360.00	75.00
533	LECTRONICS, INC.	4,029.50	
651	NICOR	11,401.51	
689	PITNEY BOWES GLOBAL	3,961.56	
752	ROCK FALLS AREA DOG CONTROL	-	480.42
	POLICE		219,870.65
07	CODE HEARING DEPARTMENT		
4931	MUNICIPAL SYSTEMS INC	4,559.31	625.12
689	PITNEY BOWES GLOBAL	3,961.56	24.92
	CODE HEARING	DEPARTMENT	650.04
10	STREET		
1289	CITY OF ROCK FALLS UTILITIES	274,811.00	1,245.73
4827	KELLEY WILLIAMSON COMPANY	7,270.95	446.13
689	PITNEY BOWES GLOBAL	3,961.56	0.10
	STREET		1,691.96

12 PUBLIC PROPERTY

ID: AP443000.WOW

INVOICES DUE ON/BEFORE 11/13/2020

VENDOR #		PAID THIS FISCAL YEAR	AMOUNT DUE
GENERAL FUN			
12	PUBLIC PROPERTY		
	CITY OF ROCK FALLS UTILITIES	274,811.00	4,511.51
2451	MENARDS	2,510.07	65.98
533	LECTRONICS, INC.	4,029.50	39.00
651	NICOR	11,401.51	196.84
	PUBLIC PROPE	RTY	4,813.33
13	FIRE		
1289	CITY OF ROCK FALLS UTILITIES		077 10
2697	A & B SUPPLY, INC.	274,811.00	977.18 45.60
4385	DINGES FIRE COMPANY	5,297.88	124.28
4443	SANDRY FIRE SUPPLY LLC	62.00	420.00
	CHARLES SCHWAB & CO INC	5,906.51	2,685.27
	EWERS GARAGE INC	1,002.22	945.54
651	NICOR	11,401.51	222.41
689	PITNEY BOWES GLOBAL	3,961.56	5.04
T0005357	TAX-EXEMPT LEASING CORP	81,965.85	57,272.32
	FIRE		62,697.64
ELECTRIC FU	ND		
20	OPERATION & MAINTENANCE		
1289	CITY OF ROCK FALLS UTILITIES	274,811.00	5,621.52
2557	ASPLUNDH TREE EXPERT CO.	138,028.80	3,947.00
4148	BHMG ENGINEERS	223,467.61	1,460.69
437	ILLINOIS MUNICIPAL ELECTRIC	2,459,231.10	
4813			170.00
4827	KELLEY WILLIAMSON COMPANY	7,270.95	132.65
5100	CASEY HOWARD		137.54
5210 533	RITZ SAFETY LLC	9,268.94	153.27
533 651	LECTRONICS, INC. NICOR	4,029.50 11,401.51	149.00 125.84
689	NICOR PITNEY BOWES GLOBAL	3,961.56	5.01
	TITUT DOUDD CHODUT	9,901.90	0.01
	OPERATION &	MAINTENANCE	365,201.27

FIBER OPTIC BROADBAND/TAXABLE

23 FIBER OPTIC BROADBAND/TAXABLE

VENDOR #	NAME		AMOUNT DUE
FIBER OPTIC 23	BROADBAND/TAXABLE FIBER OPTIC BROADBAND/TAXABLE		
	COMMUNICATIONS & ELECTRICAL SMARTRG INC	2,250.00	2,698.84 375.00
	FIBER OPTIC	BROADBAND/TAXABLE	3,073.84
SEWER FUND 30	SEWER		
4996	LAI, LTD		7,375.00
	SEWER		7,375.00
38	OPERATION & MAINTENANCE		
651	WILCO RENTAL CITY OF ROCK FALLS UTILITIES STANDARD EQUIPMENT COMPANY WM CORPORATE SERVICES, INC WHITESIDE COUNTY RECORDER MORING DISPOSAL, INC. SCHMITT PLUMBING & HEATING INC KELLEY WILLIAMSON COMPANY LECTRONICS, INC. NICOR PITNEY BOWES GLOBAL OPERATION &	2,543.56 274,811.00 1,122.81 11,582.47 947.50 263,990.16 20,035.35 7,270.95 4,029.50 11,401.51 3,961.56	28,495.19 137.94 21.50 900.00
WATER FUND 40	WATER		
1449	QUALITY READY MIX	16,288.63	787.50
	WATER		787.50
48	OPERATION & MAINTENANCE		
1224 1289 1449	AIRGAS USA LLC CITY OF ROCK FALLS UTILITIES QUALITY READY MIX	1,940.88 274,811.00 16,288.63	43.46 6,997.89 3,393.75

INVOICES DUE ON/BEFORE 11/13/2020

VENDOR #	NAME	PAID THIS FISCAL YEAR	AMOUNT DUE
WATER FUND			
48	OPERATION & MAINTENANCE		
194	GRUMMERT'S HARDWARE - R.F.	3,627.65	90.84
	GOLD STAR FS INC.	0,01,000	167.50
	ALTORFER INC.	821,635.63	1,725.00
367	HACH COMPANY	1,836.67	374.85
4027	HACH COMPANY WHITESIDE COUNTY RECORDER	947.50	21.50
4207	O'REILLY AUTOMOTIVE INC	2,238.47	10.99
4478	STERLING FENCE	519.00	490.00
4827	KELLEY WILLIAMSON COMPANY	7,270.95	300.32
55	ARAMARK UNIFORM SERVICES INC	5,406.08	105.15
651	NICOR	11,401.51	297.76
689	PITNEY BOWES GLOBAL	3,961.56	
774	ROCK RIVER READY MIX	148.50	219.70
	OPERATION	& MAINTENANCE	14,241.06
	RVICE CENTER CUSTOMER SERVICE CENTER		
1000	CITY OF ROCK FALLS UTILITIES	074 011 00	32.02
	PITNEY BOWES INC	180.04	96.89
	PITNEY BOWES GLOBAL	3,961.56	46.25
009	FILMET DOWED GLODAN	3,901.90	-10,25
	CUSTOMER	SERVICE CENTER	175.16
CUSTOMER UT	ILITY DEPOSITS		
75	CUSTOMER UTILITY DEPOSITS		
T0004046	SHAUNA OLSON		184.56
	DEBRA SNYDER		100.00
		UTILITY DEPOSITS	284.56
	COSIOMER	OTTUTTI DEFOSTIS	201,00

TOTAL ALL DEPARTMENTS

PAGE: 5

733,382.43

ORDINANCE NO. 2020-

BE IT ORDAINED BY THE CITY COUNCIL OF THE CITY OF ROCK FALLS, ILLINOIS

SECTION I

That the following sums of money, or as much thereof as may be authorized by law, to defray expenses and liabilities of the City of Rock Falls, be and the same are hereby levied for the purposes specified against all taxable property in the City of Rock Falls for the Fiscal Year beginning May 1, 2020 and ending April 30, 2021.

	Appropriated	Other <u>Sources</u>	Levied
Administration:			
Elected Officials Salaries	48,000.00		
Mayor's Expenses	2,000.00		
Information Technology Expense	1,492.00		
Hotel/Motel Admin Fee Expense	1,500.00		
Print Pub Ordinance/Notice	200.00		
Codification of Ordinances	6,000.00		
Dues/Sub/Publications	1,500.00		
Office Expense	1,500.00		
Meetings/Seminars/Schools	2,500.00		
Telephone Expense	1,000.00 68,560.00		
Legal & Prof. Expense Auditing Expense	22,000.00		
Bad Debt Expense	1,000.00		
Insurance Exp. Employee	74,848.00		
Insurance Exp. – General	276,194.00		
Property Acquisition	55,336.00		
Miscellaneous Expense	1,000.00		
RF Chamber Gen. Ofc Expense	6,000.00		
Union Drainage Tax	5,000.00		
Contingency	57,563.00		
Total Administration	\$633,193.00	\$430,477.51	\$202,715.49
City Administrator:			
Salary/Wages	93,681.00		
Vehicle Allowance	1,200.00		
Office Expense	1,500.00		
Information Technology Expense	1,194.00		
Mtgs-Sem-Conf-School	1,000.00		
Telephone	1,054.00		
Insurance Expense Employee	21,956.00		
Miscellaneous Expense	250.00		
Contingency Total Gity Advantation	12,184.00	\$134,019.00	\$0.00
Total City Administrator	\$134,019.00	\$134,019.00	\$0.00
Planning/Zoning:			
Print/Publishing Ord/Notices	100.00		
Dues/Sub/Publications	275.00		
Postage & Office Supplies	750.00		
Meetings/Seminars/Conferences/Schools	450.00		
Legal & Professional Expense	2,500.00		
Miscellaneous Expense	50.00		
Contingency Total Planning/Zoning	413.00	\$4,538.00	\$0.00
Total Planning/Zoning	\$4,538.00	φ±,000,00	φ υ, υυ

Building Department:			
Salary/Wages	168,349.00		
Dues/Subscriptions/Publications	1,400.00		
Office Expense	5,000.00		
Overtime	200.00		
Meetings/Seminars/Schools	1,500.00		
Vehicle Gas & Oil	1,000.00		
Vehicle Maint, & Operation	1,000.00		
Emergency Building Inspection	250.00		
Telephone Expense	1,600.00		
Legal Expense	2,000.00		
Insurance Expense Employee	81,674.00		
Information Technology Expense	1,193.00		
Miscellaneous Expense	500.00		
Contingency	26,567.00		
Total Building Department	\$292,233.00	\$292,233.00	\$0.00
Business Office:			
Elected Officials Salaries			
Salary/Wages	151,340.00		
Dues/Subscriptions/Publications	1,500.00		
Office Expense	17,840.00		
Information Technology Expense	1,790.00		
Overtime	200.00		
Meetings/Seminar/Conference	600.00		
Telephone Expense	1,415.00		
Insurance Expense - Employee	29,848.00		
Miscellaneous Expense	1,000.00		
Contingency	20,554.00		
Total Business Office	226,087.00	\$226,087.00	\$0.00
			<u> </u>
Police Department:			
Non-Sworn Wage	112,496.00		
Overtime/Sworn	40,000.00		
Overtime - Non-Sworn	500.00		
Insurance Employee	275,283.00		
ICMA-RA Contribution	6,687.00		
Sworn Police Wages	1,476,561.00		
Sev. Bonus Sick Pay	2,000.00		
Education Pay	8,900.00		
New Cars	46,102.00		
Dues/Sub./Publ.	4,220.00		
Postage/Office Supp.	4,500.00		
New Equipment	10,374.00		
R & M - Equipment	4,000.00		
Contrib to Police Pens.	587,884.00		
Commissioner's Expenses	4,038.00		
R & M - Building	7,500.00		
Rabies Control	6,000.00		
Radio Expense	4,000.00		
Telephone Expense	12,396.00		
Service Contracts	46,296.00		
Mtgs/Conf/Sem/Sch	11,000.00		
Vehicle Gas & Oil	30,000.00		
Veh Oper./Maint.	15,000.00		
Firearms Training	9,000.00		
Utilities	12,920.00		
Heating Gas Expense			
filming out imposite	1,500.00		

Legal & Prof. Exp.	3,000.00		
Community Policing	200.00		
Sex Offender Registration Expense	1,500.00		
Printing	1,000.00		
Photographic Exp	500.00		
Police Supplies	1,000.00		
Uniform Expense	15,000.00		
Janitor Supplies	1,000.00		
Police Investigation	4,500.00		
Towing	800.00		
Physicals	260.00		
Safety Expense	2,000.00		
Misc Exp.	500.00		
Dispatch Consolidation	360,000.00		
Information Technology	14,017.00		
Contingency	314,444.00		
Total Police Department	\$3,458,878.00	\$2,736,579.35	\$722,298.65
	<u></u>		
Code Hearing Department:			
Office Supplies	2,500.00		
Monthly Software License	3,600.00		
MSI Commision	7,500.00		
Legal Expenses	500.00		
Professional Expenses	9,000.00		
Miscellaneous Expense	1,000.00		
Contingency	2,410.00		
Total Code Hearing Department	26,510.00	\$26,510.00	\$0.00
Street Department:			
Overtime	20,000.00		
Grounds Maintenance	10,000.00		
Sidewalk repairs	50,000.00		
Salaries	309,258.00		
Insurance-Employee	86,017.00		
Postage & Office Sup.	500.00		
New Equipment	5,000.00		
Repair & Maint Equip.	20,000.00		
Snow Removal/Meals	500.00		
Information Technology	597.00		
Alarm Expense	2,000.00		
Sign Material	7,000.00		
Loan/Principal	80,139.00		
Loan/Interest	8,928.00		
Radio Expense	250.00		
Bldg Maint. & Repair	3,000.00		
Vehicle Gas & Oil	13,500.00		
Veh. Operation & Maint.	20,000.00		
Tree & Stump Removal	7,500.00		
Paint & Painting Sup.	10,000.00		
Utilites	7,985.00		
Telephone Expense	5,300.00		
Heating Gas Expense	4,500.00		
Legal & Professional Exp	250.00		
Sales tax project-Infrast.	1,350,000.00		
Engineering/Sales Tax Project	10,000.00		
Barricade Expense	500.00		
Uniform Expense	1,100.00		
Janitor Supplies	5,000.00		
Small Tools	500.00		
Supplies	500.00		
	*		

Physicals	375.00		
Safety Expense	2,500.00		
Miscellaneous Expense	2,000.00		
Contingency	204,470.00		
Total Steet Department	\$2,249,169.00	\$2,249,169.00	\$0.00
Public Property:			
Heater & A/C Repairs	3,000.00		
Grounds Maintenance	1,000.00		
New Equipment	200.00		
Equipment Rental			
Repair & Maint. Equipment	1,000.00		
Bldg. Maint & Repairs	5,000.00		
Community Building - R & M	5,000.00		
Equipment Gas & Oil	200.00		
Utilities	57,950.00		
Fire Alarm Service Expense	4,000.00		
Heating Gas Expense	1,200.00		
Limestone Building Expense	10,000.00		
Janitors Supplies	1,000.00		
Volunteer Projects	500.00		
Miscellaneous Expense	500.00		
Emerald Ash Borer/Misc Exp	1,000.00		
Contingency	9,155.00		
Total Public Property	\$100,705.00	\$100,705.00	\$0.00
Fire Department:	F0.00		
Fire Investigation	50.00		
Overtime Lease Research	60,000.00		
Insurance-Employee	204,124.00		
ICMA-RA Contribution	2,615.00		
Paid on Call Firemen	6,000.00		
Holiday/Vacation Pay	35,239.00		
Sworn Fire Salaries/Wages	848,288.00		
Dues/Subscription/Pubs	4,080.00		
Postage & Office Supplies	1,140.00		
New Equipment	19,190.00		
R & M Equipment	11,000.00 530.00		
ESDA R & M Equipment			
Commissioner's Expenses Fire Truck/Principal	4,038.00 76,605.00		
Radio Expense	1,500.00		
Telephone Expense	5,855.00		
R & M Building	5,000.00		
Meetings/Seminars/Schools	2,500.00		
Interest Expense	16,602.00		
Vehicle Gas & Oil	10,000.00		
Vehicle Operation & Maint.	25,000.00		
Utilities	9,150.00		
Heating Gas	3,000.00		
Legal & Professional Exp	2,500.00		
Uniform Expense	4,000.00		
Janitors Supplies	1,000.00		
Fire Supplies & Chemicals	1,500.00		
Physicals	500.00		
Safety Expense	100.00		
Micellaneous Expense	300.00		
Information Technology	1,343.00		
Training Materials	100.00		
Public Education Materials	100.00		

Contingency	136,295.00	to co m oo oo	# (10 C I E OF
Total Fire Department	\$1,499,244.00	\$868,598.03	\$630,645.97
Social Security/Medicare/IMRF:			
Social Security	56,651.00		
Medicare	44,832.00		
IL Municipal Retirement	79,504.00		
Contingency	18,099.00		
TOTAL	\$199,086.00	\$23,098.00	\$175,988.00
Workers Comp/General Liability			
Operating Transfer Out	230,000.00		
TOTAL	\$230,000.00	\$45,803.76	\$184,196.24
	\$9,053,662.00	\$7,137,817.65	\$1,915,844.35

SECTION II

That the following is a statement in detail of the purposes for which this levy is made where such purposes are not to be included in the General Levy Limits, but are additional hereto pursuant to Statute as indicated.

Police Pension

There is hereby levied for the purpose of paying the City's share of Police Pension the sum of **\$661,484.00** in accordance with Chapter 40 ILCS 5/3-125 of the Illinois Compiled Statutes.

Fire Pension

There is hereby levied for the purpose of paying the City's share of Firemen's Pension the sum of **\$512,559.00** in accordance with Chapter 40 ILCS 5/4-118 of the Illinois Compiled Statutes.

Illinois Municipal Retirement Fund

There is hereby levied for the purpose of paying the City's share of Illinois Municipal Retirement the sum of \$77,423.00 in accordance with Chapter 40 ILCS 5/7-171 of the Illinois Compiled Statutes.

Police Protection

There is hereby levied a Police Protection Tax for the sum of **\$60,814.65** but not to exceed \$.075 cents per \$100 assessed valuation in accordance with Chapter 65 ILCS 5/11-1-3 of the Illinois Compiled Statutes.

Fire Protection

There is hereby levied a Fire Protection Tax for the sum of **\$60,814.65** but not to exceed \$.075 cents per \$100 assessed valuation in accordance with Chapter 65 ILCS 5/11-7-1 of the Illinois Compiled Statutes.

Social Security

There is hereby levied for the purpose of paying City's share of Social Security and Medicare Tax the sum of **\$98,565.00** in accordance with Chapter 40 ILCS 5/21-110 of the Illinois Compiled Statutes.

Tort Fund

There is hereby levied for the purpose of paying liability and property damage insurance the sum of **\$71,836.35** in accordance with Chapter 745 ILCS 10/9-107 of the Illinois Compiled Statutes.

Worker's Compensation

There is hereby levied for the purpose of paying Worker's Compensation Insurance the sum of **\$112,359.89** in accordance with Chapter 745 ILCS 10/9-107 of the Illinois Compiled Statutes.

SUMMARY OF TAXES LEVIED

General Corporate	\$202,715.49
Police Pension	\$661,484.00
Fire Pension	\$512,559.00
Illinois Municipal Retirement Fund	\$77,423.00
Police Protection Tax	\$60,814.65
Fire Protection Tax	\$60,814.65
Fire Prot/Rescue/Emer	\$57,272.32
Social Security/Medicare	\$98,565.00
Tort Fund	\$71,836.35
Worker's Compensation	\$112,359.89
	\$1,915,844.35

SECTION III

The Deputy City Clerk of Rock Falls, Illinois is hereby directed forthwith to file a certified copy of this ordinance with the County Clerk.

SECTION IV

This ordinance shall be in full force and effect after its passage and approval and shall be published in pamphlet form according to law.

Section 1. The City Council finds that the customary practice of requiring a first and second reading of ordinances is not applicable or necessary in the case of this ordinance, and a first reading preliminary to adoption hereof is hereby waived, and this ordinance shall become effective upon its passage.

Section 2. All prior ordinances in conflict herewith are hereby repealed.

Section 3. If any section, paragraph, sentence, clause or other portion of this ordinance is held or deemed to be unconstitutional or invalid, then such holding or finding of unconstitutionality or invalidity shall not affect the validity of the remaining provisions of this ordinance.

Section 4. This ordinance shall be effective upon its adoption, passage and publication in pamphlet form.

Passed this _____ day of December, 2020.

William B. Wescott, Mayor

ATTEST:

ORDINANCE NO. 2020-

AN ORDINANCE ABATING THE TAX HERETOFORE LEVIED FOR THE YEAR 2020 TO PAY DEBT SERVICE ON \$5,300,000 GENERAL OBLIGATION BONDS (Alternate Revenue Sources), SERIES 2017 OF THE CITY OF ROCK FALLS WHITESIDE COUNTY, ILLINOIS

WHEREAS, the City Council ("Council") of the City of Rock Falls, Whiteside County, Illinois, ("issuer") by Ordinance adopted on the 4th day of April, 2017, said Ordinance being adopted as Ordinance No. 2017-2301 which did provide for the issue of an amount not to exceed \$5,300,000 General Obligation Alternate Bonds (Alternate Revenue Source) (the "Bonds") and the levy of a direct annual tax sufficient to pay principal and interest on the Bonds; and

WHEREAS, the issuer will have pledge revenues (as defined in the Ordinance) available for the purpose of paying the debt service due on the bonds during the next succeeding bond year; and

WHEREAS, it is necessary and in the best interest of the issuer that the tax heretofore levied for the year 2020 to pay such debt service on the bonds be abated;

NOW THEREFORE, BE IT AND IT IS HEREBY ORDAINED by the City Council of the City of Rock Falls, Whiteside County, Illinois as follows:

Section I. <u>Abatement of Tax.</u> The tax hereto levied for the year 2020 in the Ordinance is hereby abated in its entirety, said levy having been determined previously to be in the amount of **\$347,305.00**.

Section II. <u>Filing of Ordinance</u>. Forthwith upon the adoption of this Ordinance, the Municipal Clerk of the City of Rock Falls shall file a certified copy hereof with the County Clerk of Whiteside County, Illinois and it shall be the duty of said County Clerk to abate said tax levied for the year 2020 in accordance with the provision hereof.

Section III. <u>Effective Date.</u> This Ordinance shall be in full force and effect forthwith upon its adoption.

This ordinance shall be published in pamphlet form and shall be effective upon adoption and passage.

Passed by the City Council of the City of Rock Falls this _____ day of December, 2020.

William B. Wescott, Mayor

Attest:

ORDINANCE NO. 2020-

AN ORDINANCE ABATING THE TAX HERETOFORE LEVIED FOR THE YEAR 2020 TO PAY DEBT SERVICE ON \$2,115,000 GENERAL OBLIGATION BONDS (Alternate Revenue Sources), SERIES 2016 OF THE CITY OF ROCK FALLS WHITESIDE COUNTY, ILLINOIS

WHEREAS, the City Council ("Council") of the City of Rock Falls, Whiteside County, Illinois, ("issuer") by Ordinance adopted on the 16th day of August, 2016, said Ordinance being adopted as Ordinance No. 2016-2278 which did provide for the issue of an amount not to exceed \$2,115,000 General Obligation Alternate Bonds (Alternate Revenue Source) (the "Bonds") and the levy of a direct annual tax sufficient to pay principal and interest on the Bonds; and

WHEREAS, the issuer will have pledge revenues (as defined in the Ordinance) available for the purpose of paying the debt service due on the bonds during the next succeeding bond year; and

WHEREAS, it is necessary and in the best interest of the issuer that the tax heretofore levied for the year 2020 to pay such debt service on the bonds be abated;

NOW THEREFORE, BE IT AND IT IS HEREBY ORDAINED by the City Council of the City of Rock Falls, Whiteside County, Illinois as follows:

Section I. <u>Abatement of Tax.</u> The tax hereto levied for the year 2020 in the Ordinance is hereby abated in its entirety, said levy having been determined previously to be in the amount of **\$146,400.00**.

Section II. <u>Filing of Ordinance</u>. Forthwith upon the adoption of this Ordinance, the Municipal Clerk of the City of Rock Falls shall file a certified copy hereof with the County Clerk of Whiteside County, Illinois and it shall be the duty of said County Clerk to abate said tax levied for the year 2020 in accordance with the provision hereof.

Section III. <u>Effective Date.</u> This Ordinance shall be in full force and effect forthwith upon its adoption.

This ordinance shall be published in pamphlet form and shall be effective upon adoption and passage.

Passed by the City Council of the City of Rock Falls this _____ day of December, 2020.

William B. Wescott, Mayor

Attest:

ORDINANCE NO.

AN ORDINANCE ABATING THE TAX HERETOFORE LEVIED FOR THE YEAR 2020 TO PAY DEBT SERVICE ON \$9,200,000 GENERAL OBLIGATION BONDS (Electric System Alternate Revenue Source), SERIES 2018A OF THE CITY OF ROCK FALLS WHITESIDE COUNTY, ILLINOIS

WHEREAS, the City Council ("Council") of the City of Rock Falls, Whiteside County, Illinois, ("issuer") by Ordinance adopted on the 19th day of June, 2018, said Ordinance being adopted as Ordinance No. 2018-2381 which did provide for the issue of an amount not to exceed \$9,200,000 General Obligation Bonds (Electric System Alternate Revenue Source) (the "Bonds") and the levy of a direct annual tax sufficient to pay principal and interest on the Bonds; and

WHEREAS, the issuer will have pledge revenues (as defined in the Ordinance) available for the purpose of paying the debt service due on the bonds during the next succeeding bond year; and

WHEREAS, it is necessary and in the best interest of the issuer that the tax heretofore levied for the year 2020 to pay such debt service on the bonds be abated;

NOW THEREFORE, BE IT AND IT IS HEREBY ORDAINED by the City Council of the City of Rock Falls, Whiteside County, Illinois as follows:

Section I. <u>Abatement of Tax.</u> The tax hereto levied for the year 2020 in the Ordinance is hereby abated in its entirety, said levy having been determined previously to be in the amount of **\$518,800.00**.

Section II. <u>Filing of Ordinance</u>. Forthwith upon the adoption of this Ordinance, the Municipal Clerk of the City of Rock Falls shall file a certified copy hereof with the County Clerk of Whiteside County, Illinois and it shall be the duty of said County Clerk to abate said tax levied for the year 2020 in accordance with the provision hereof.

Section III. <u>Effective Date.</u> This Ordinance shall be in full force and effect forthwith upon its adoption.

This ordinance shall be published in pamphlet form and shall be effective upon adoption and passage.

Passed by the City Council of the City of Rock Falls this _____ day of December, 2020.

William B. Wescott, Mayor

Attest:

ORDINANCE NO. 2020-

AN ORDINANCE ABATING THE TAX HERETOFORE LEVIED FOR THE YEAR 2020 TO PAY DEBT SERVICE ON \$1,200,000 GENERAL OBLIGATION BONDS (Waterworks System Alternate Revenue Source), SERIES 2018B OF THE CITY OF ROCK FALLS WHITESIDE COUNTY, ILLINOIS

WHEREAS, the City Council ("Council") of the City of Rock Falls, Whiteside County, Illinois, ("issuer") by Ordinance adopted on the 19th day of June, 2018, said Ordinance being adopted as Ordinance No. 2018-2379 which did provide for the issue of an amount not to exceed \$1,200,000 General Obligation Bonds (Waterworks System Alternate Revenue Source) (the "Bonds") and the levy of a direct annual tax sufficient to pay principal and interest on the Bonds; and

WHEREAS, the issuer will have pledge revenues (as defined in the Ordinance) available for the purpose of paying the debt service due on the bonds during the next succeeding bond year; and

WHEREAS, it is necessary and in the best interest of the issuer that the tax heretofore levied for the year 2020 to pay such debt service on the bonds be abated;

NOW THEREFORE, BE IT AND IT IS HEREBY ORDAINED by the City Council of the City of Rock Falls, Whiteside County, Illinois as follows:

Section I. <u>Abatement of Tax.</u> The tax hereto levied for the year 2020 in the Ordinance is hereby abated in its entirety, said levy having been determined previously to be in the amount of **\$88,275.00**.

Section II. <u>Filing of Ordinance</u>. Forthwith upon the adoption of this Ordinance, the Municipal Clerk of the City of Rock Falls shall file a certified copy hereof with the County Clerk of Whiteside County, Illinois and it shall be the duty of said County Clerk to abate said tax levied for the year 2020 in accordance with the provision hereof.

Section III. <u>Effective Date.</u> This Ordinance shall be in full force and effect forthwith upon its adoption.

This ordinance shall be published in pamphlet form and shall be effective upon adoption and passage.

Passed by the City Council of the City of Rock Falls this _____ day of December, 2020.

William B. Wescott, Mayor

Attest:

ORDINANCE NO. 2020-

AN ORDINANCE ABATING THE TAX HERETOFORE LEVIED FOR THE YEAR 2019 TO PAY DEBT SERVICE ON \$1,200,000 GENERAL OBLIGATION BONDS (Sewerage System Alternate Revenue Source), SERIES 2018C OF THE CITY OF ROCK FALLS WHITESIDE COUNTY, ILLINOIS

WHEREAS, the City Council ("Council") of the City of Rock Falls, Whiteside County, Illinois, ("issuer") by Ordinance adopted on the 19th day of June, 2018, said Ordinance being adopted as Ordinance No. 2018-2380 which did provide for the issue of an amount not to exceed \$1,200,000 General Obligation Bonds (Sewerage System Alternate Revenue Source) (the "Bonds") and the levy of a direct annual tax sufficient to pay principal and interest on the Bonds; and

WHEREAS, the issuer will have pledge revenues (as defined in the Ordinance) available for the purpose of paying the debt service due on the bonds during the next succeeding bond year; and

WHEREAS, it is necessary and in the best interest of the issuer that the tax heretofore levied for the year 2020 to pay such debt service on the bonds be abated;

NOW THEREFORE, BE IT AND IT IS HEREBY ORDAINED by the City Council of the City of Rock Falls, Whiteside County, Illinois as follows:

Section I. <u>Abatement of Tax.</u> The tax hereto levied for the year 2020 in the Ordinance is hereby abated in its entirety, said levy having been determined previously to be in the amount of **\$109,900.00**.

Section II. <u>Filing of Ordinance</u>. Forthwith upon the adoption of this Ordinance, the Municipal Clerk of the City of Rock Falls shall file a certified copy hereof with the County Clerk of Whiteside County, Illinois and it shall be the duty of said County Clerk to abate said tax levied for the year 2020 in accordance with the provision hereof.

Section III. <u>Effective Date.</u> This Ordinance shall be in full force and effect forthwith upon its adoption.

This ordinance shall be published in pamphlet form and shall be effective upon adoption and passage.

Passed by the City Council of the City of Rock Falls this _____ day of December, 2020.

William B. Wescott, Mayor

Attest:

CITY OF ROCK FALLS

ORDINANCE NO.

ORDINANCE AMENDING CHAPTER 18, ARTICLE IV, SECTION 18-86 OF THE ROCK FALLS MUNICIPAL CODE REMOVING ONE-WAY STREET DESIGNATION OF ALLEY BETWEEN E. 5TH STREET AND DIXON AVENUE

ADOPTED BY THE

CITY COUNCIL

OF THE

CITY OF ROCK FALLS

THIS _____ DAY OF _____, 2020

Published in pamphlet form by authority of the City Council of the City of Rock Falls, Illinois, this _____ day of _____, 2020.

ORDINANCE NO.

ORDINANCE AMENDING CHAPTER 18, ARTICLE IV, SECTION 18-86 OF THE ROCK FALLS MUNICIPAL CODE REMOVING ONE-WAY STREET DESIGNATION OF ALLEY BETWEEN E. 5TH STREET AND DIXON AVENUE

WHEREAS, Section 11-80-2 of the Illinois Municipal Code (65 ILCS 5/1-1-1 et. seq.) authorizes the corporate authorities of any municipality to regulate the use of its streets and other municipal property within its jurisdiction; and

WHEREAS, following an investigation and survey of traffic conditions on the portion of an alley between East 5th Street bearing southbound from its intersection with Dixon Avenue, the Ordinance/License/Personnel/Safety ("OLPS") Committee has recommended that the one-way street designation in place thereof be removed; and

WHEREAS, the Corporate Authorities of the City have determined it in the best interests of the City and its residents to adopt the recommendation of the OLPS Committee and to remove such restrictions along the alley between East 5th Street and Dixon Avenue, all as more specifically set forth herein.

NOW, THEREFORE, BE IT ORDAINED, by the Mayor and City Council of the City of Rock Falls, Whiteside County, Illinois as follows:

SECTION 1: The City hereby finds that all of the recitals contained in the preambles to this Ordinance are true and correct and does incorporate them into this Ordinance by this reference.

SECTION 2: Chapter 18, Article IV, Section 18-86(6) of the Rock Falls Municipal Code, as amended, shall be further amended to read as follows:

"Sec. 18-86. – Designated.

The following streets shall be designated as one-way streets:

- •••
- (6) Intentionally deleted;"

SECTION 3: In all other respects, Chapter 18, Article IV, Section 18-86 of the Rock Falls Municipal Code shall remain in full force and effect as previously adopted and/or amended.

SECTION 4: The Supervisor of the City's Street Department, or his or her designee, is hereby authorized and directed to do all such actions as are necessary or required to reflect the removal of such one-way designation along the aforementioned alley and to place such other signage along said alley as may be necessary or appropriate for the public safety.

SECTION 5: The provisions and sections of this Ordinance shall be deemed to be separable and the invalidity of any portion of this ordinance shall not affect the validity of the remainder.

SECTION 6: The City Clerk is directed to publish this Ordinance in pamphlet form.

SECTION 7: This Ordinance shall be in full force and effect from and after its passage and approval and publication as required by law.

Approved this _____ day of _____, 2020.

Mayor

ATTEST:

City Clerk

AYE

NAY

CITY OF ROCK FALLS

ORDINANCE NO.

ORDINANCE AMENDING CHAPTER 18, ARTICLE VI, SECTION 18-152 OF THE ROCK FALLS MUNICIPAL CODE REMOVING NO PARKING DESIGNATION ALONG SOUTHERLY PORTIONS OF EAST 2ND STREET

ADOPTED BY THE

CITY COUNCIL

OF THE

CITY OF ROCK FALLS

THIS _____ DAY OF _____, 2020

Published in pamphlet form by authority of the City Council of the City of Rock Falls, Illinois, this _____ day of _____, 2020.

ORDINANCE NO.

ORDINANCE AMENDING CHAPTER 18, ARTICLE VI, SECTION 18-152 OF THE ROCK FALLS MUNICIPAL CODE REMOVING NO PARKING DESIGNATION ALONG SOUTHERLY PORTIONS OF EAST 2ND STREET

WHEREAS, Section 11-80-2 of the Illinois Municipal Code (65 ILCS 5/1-1-1 et. seq.) authorizes the corporate authorities of any municipality to regulate the use of its streets and other municipal property within its jurisdiction; and

WHEREAS, following an investigation and survey of traffic conditions on the southerly portion of East 2nd Street, the Ordinance/License/Personnel/Safety ("OLPS") Committee has recommended that the no-parking designation on the south sides of said East 2nd Street from Avenue E east to the city limits be removed; and

WHEREAS, the Corporate Authorities of the City have determined it in the best interests of the City and its residents to adopt the recommendation of the OLPS Committee and to remove such no-parking restriction along the southerly portion of East 2nd Street, all as more specifically set forth herein.

NOW, THEREFORE, BE IT ORDAINED, by the Mayor and City Council of the City of Rock Falls, Whiteside County, Illinois as follows:

SECTION 1: The City hereby finds that all of the recitals contained in the preambles to this Ordinance are true and correct and does incorporate them into this Ordinance by this reference.

SECTION 2: Chapter 18, Article VI, Section 18-152(b)(25) of the Rock Falls Municipal Code, as amended, shall be further amended to read as follows:

"Sec. 18-152. – Prohibited areas.

...

- (b) *Specific locations*. Parking is prohibited on the following named streets:
 - (25) On the north side of East 2nd Street from Wood Avenue east to the city limits.

SECTION 3: In all other respects, Chapter 18, Article VI, Section 18-152(b) of the Rock Falls Municipal Code shall remain in full force and effect as previously adopted and/or amended.

SECTION 4: The Supervisor of the City's Street Department, or his or her designee, is hereby authorized and directed to do all such actions as are necessary or required to reflect the

removal of such restrictions on parking along the southerly side of East 2nd Street as provided for herein.

SECTION 5: The provisions and sections of this Ordinance shall be deemed to be separable and the invalidity of any portion of this ordinance shall not affect the validity of the remainder.

SECTION 6: The City Clerk is directed to publish this Ordinance in pamphlet form.

SECTION 7: This Ordinance shall be in full force and effect from and after its passage and approval and publication as required by law.

Approved this _____ day of _____, 2020.

Mayor

ATTEST:

City Clerk

AYE

NAY

CITY OF ROCK FALLS

ORDINANCE NO.

ORDINANCE AMENDING CHAPTER 16, ARTICLE V AUTHORIZING THE DELIVERY AND CARRY OUT OF ALCOHOL BY LICENSED ESTABLISHMENTS

ADOPTED BY THE

CITY COUNCIL

OF THE

CITY OF ROCK FALLS

THIS 17TH DAY OF NOVEMBER, 2020

Published in pamphlet form by authority of the City Council of the City of Rock Falls, Illinois, this 17th day of November, 2020.

ORDINANCE NO.

ORDINANCE AMENDING CHAPTER 16, ARTICLE V AUTHORIZING THE DELIVERY AND CARRY OUT OF ALCOHOL BY LICENSED ESTABLISHMENTS

WHEREAS, an outbreak of a novel coronavirus, referred to as COVID-19, has emerged globally and has spread throughout the United States of America and the State of Illinois (the "State"); and

WHEREAS, as a result of the COVID-19 outbreak the World Health Organization has declared a pandemic; and

WHEREAS, in response to the pandemic, the Governor of the State of Illinois (the "Governor") has declared a state of emergency (the "Declaration), which Declaration, among other things, generally limits the operation of "non-essential" businesses and has been continued and extended throughout the date of this Ordinance; and

WHEREAS, in response to the economic impact of COVID-19 and the Declaration on establishments holding liquor licenses for the retail sale of alcohol, the State legislature amended the Illinois Liquor Control Act, 235 ILCS 5/1-1 et. seq. (the "Act"), to temporarily provide for the delivery and carry out of mixed drinks pursuant to Section 6-28.8 of the Act; and

WHEREAS, the Illinois Liquor Control Commission has further issued guidance permitting licensed retailers to conduct "to go" sales, curbside deliveries, and home residential deliveries on a temporary basis for the duration of the COVID-19 pandemic; and

WHEREAS, the foregoing temporary authorizations are subject to approval by the City and its local liquor control commission; and

WHEREAS, in connection with the foregoing, the Mayor and City Council desire to amend the Rock Falls Municipal Code to similarly permit certain retail establishments holding liquor licenses issued by the City to make such temporary sales and deliveries, all as more specifically set forth herein.

NOW, THEREFORE, BE IT ORDAINED, by the Mayor and City Council of the City of Rock Falls, Whiteside County, Illinois as follows:

SECTION 1: The preambles to this Ordinance are true and correct and are hereby incorporated into this Section 1 as if more fully set forth herein.

SECTION 2: Chapter 16, Article V of the Rock Falls Municipal Code is hereby amended by the addition of a new Section 16-399 entitled "Delivery and Carry Out of Mixed Drinks", to read as follows:

"Sec. 16-399. – Delivery and Carry Out of Mixed Drinks.

(a) Definitions. The following words, terms and phrases, when used in this section, shall have the meanings ascribed to them in this subsection (a), except where the context clearly indicates a different meaning:

Cocktail or *mixed drink* means any beverage obtained by combining ingredients alcoholic in nature, whether brewed, fermented, or distilled, with ingredients non-alcoholic in nature, such as fruit juice, lemonade, cream, or a carbonated beverage.

Original container means a container that is filled, sealed, and secured by a retail licensee's employee at the retail licensee's location with a tamper-evident lid or cap.

Retail licensee means any establishment holding a valid Class A-1, A-2, B-1, B-2, B-3, E-1 or E-2 liquor license issued by the city.

Sealed container means a rigid container that contains a mixed drink, is new, has never been used, has a secured lid or cap designed to prevent consumption without removal of the lid or cap, and is tamper-evident. "Sealed container" does not include a container with a lid with sipping holes or openings for straw or a container made of plastic, paper, or polystyrene foam.

Tamper-evident means a lid or cap that has been sealed with tamper-evident covers, including, but not limited to, wax dip or heat shrink wrap.

(b) Sale of Mixed Drinks. A cocktail or mixed drink placed in a sealed container by a retail licensee at the retail licensee's location may be transferred and sold for off-premises consumption if the following requirements are met:

- (1) the cocktail is transferred within the licensed premises, by a curbside pickup, or by delivery by an employee of the retail licensee who:
 - (i) has been trained in accordance with the provisions of Section 6-27.1 of the Illinois Liquor Control Act (235 ILCS 5/6-27.1);
 - (ii) is at least twenty-one (21) years of age; and
 - (iii) upon delivery, verifies the age of the person to whom the cocktail is being delivered and that the person does not exhibit physical signs of intoxication or impairment from consumption of alcohol;
- (2) if the employee delivering the cocktail is not able to safely verify a person's age or level of intoxication upon delivery, the employee shall cancel the sale of alcohol and return the product to the retail licensee;

- (3) the sealed container is placed in the trunk of the vehicle or if there is no trunk, in the vehicle's rear compartment that is not readily accessible to the passenger area;
- (4) the sealed container shall be affixed with a label or tag that contains the following information:
 - (i) the cocktail or mixed drink ingredients, type, and name of alcohol;
 - (ii) the name, license number, and address of the retail licensee that filled the original container and sold the product and the date sold;
 - (iii) the volume of the cocktail or mixed drink in the sealed container; and
 - (iv) the sealed container was filled less than seven (7) days before the date of sale.

(c) Compliance with Executive Orders. If there is an executive order of the Governor of the State of Illinois in effect during a disaster, the employee delivering the mixed drink or cocktail must comply with any requirements of that executive order, including, but not limited to, wearing gloves and a mask and maintaining distancing requirements when interacting with the public.

(d) Limitations. Cocktails or mixed drinks may not be sold or delivered, and the authorizations of this section do not permit such sale or delivery if:

- (1) a third party not employed by the retail licensee delivers the cocktail or mixed drink;
- (2) a container of a mixed drink or cocktail is not tamper-evident and sealed;
- (3) a container of a mixed drink or cocktail is to be transported in the passenger area of a vehicle;
- (4) a mixed drink or cocktail is delivered by a person or to a person who is under the age of twenty-one (21);
- (5) the person delivering a mixed drink or cocktail fails to verify the age of the person to whom the mixed drink or cocktail is being delivered; or
- (6) the person to whom the mixed drink or cocktail is to be delivered exhibits physical signs of intoxication or impairment due to consumption of alcohol

(e) Violations. Any violations of this section shall be subject to any applicable penalties, including, but not limited to, the penalties specified under Section 11-502 of the

Illinois Vehicle Code (625 ILCS 5/1-1 et. seq.) and the penalties contained within the Rock Falls Municipal Code applicable to violation of the ordinances regulating sale of alcoholic liquor.

(f) This section shall be effective beginning on and after its effective date and shall expire on June 1, 2021 unless further extended by ordinance approved by the city council and mayor."

SECTION 3: Chapter 16, Article V of the Rock Falls Municipal Code is hereby amended by the addition of a new Section 16-400 entitled "Temporary Deliveries by Licensed Retailers", to read as follows:

"Sec. 16-400. – Temporary Deliveries by Licensed Retailers.

(a) Temporary Deliveries Authorized. All licensees shall be temporarily permitted to conduct "to go" sales, curbside deliveries, and home residential deliveries of alcoholic liquor in accordance with this section.

(b) Requirements. No temporary deliveries of alcoholic liquor shall be permitted unless the following requirements are met:

- (1) the alcoholic liquor is transferred within the licensed premises, by a curbside pickup, or by delivery to a residence by an employee of the licensee who:
 - (i) has been trained in accordance with the provisions of Section 6-27.1 of the Illinois Liquor Control Act (235 ILCS 5/6-27.1);
 - (ii) is at least twenty-one (21) years of age;
 - (iii) upon delivery, observes the appearance of the recipient at a safe social distance, and if necessary, requires the examination of the recipient's identification to ensure the recipient is over the age of twenty-one (21) and, if delivery is by curbside pickup by the customer, the customer does not exhibit physical signs of intoxication or impairment form consumption of alcohol. If the employee delivering the alcoholic liquor is not able to safely verify the recipient's age or level of intoxication upon delivery, the employee shall cancel the sale of alcohol and return the product to the licensed premises.
- (2) the alcoholic liquor is sold in its original package only.

(c) Home Residential Deliveries. The delivery of alcoholic liquor to a residence must be made in connection with and ancillary to the sale of food only. No third-party delivery services may be used to deliver any alcoholic liquor authorized hereunder.

(d) Violations. Any violations of this section shall be subject to any applicable penalties, including, but not limited to, the penalties specified under Section 11-502 of the

Illinois Vehicle Code (625 ILCS 5/1-1 et. seq.) and the penalties contained within the Rock Falls Municipal Code applicable to violation of the ordinances regulating sale of alcoholic liquor.

(e) This section shall be effective beginning on and after its effective date and shall be automatically rescinded following the expiration or earlier termination of the Governor of the State of Illinois' declaration of a state of emergency in response to the COVID-19 pandemic."

SECTION 4: In all other respects, Chapter 16, Article V of the Rock Falls Municipal Code shall remain in full force and effect as previously adopted and/or amended.

SECTION 5: The provisions and sections of this Ordinance shall be deemed separable and the invalidity of any portion of this ordinance shall not affect the validity of the remainder.

SECTION 6: The City Clerk is directed to publish this Ordinance in pamphlet form.

SECTION 7: This Ordinance shall be in full force and effect from and after its passage and approval and publication as required by law.

Approved this 17th day of November, 2020.

Mayor

ATTEST:

City Clerk

AYE

NAY

CITY OF ROCK FALLS

ORDINANCE NO.

ORDINANCE APPROVING GRANT OF UTILITY EASEMENTS TO COMMONWEALTH EDISON

ADOPTED BY THE

CITY COUNCIL

OF THE

CITY OF ROCK FALLS

THIS _____ DAY OF _____, 2020

Published in pamphlet form by authority of the City Council of the City of Rock Falls, Illinois, this _____ day of _____, 2020.

ORDINANCE NO.

ORDINANCE APPROVING GRANT OF UTILITY EASEMENTS TO COMMONWEALTH EDISON

WHEREAS, in connection with the expansion of service to the City of Rock Falls (the "City"), Commonwealth Edison ("ComEd") desires to obtain easements for the construction and maintenance of electrical utilities across the recreational trail, all as more particularly described on Group Exhibit A, attached hereto (the "Electric Utility Easement"); and

WHEREAS, the Mayor and the City Council (collectively, the "Corporate Authorities") deem it in the best interests of the City to approve entering into the Electric Utility Easements.

NOW, THEREFORE, BE IT ORDAINED by the Mayor and the City Council of the City of Rock Falls, as follows:

SECTION 1: The Mayor and the City Council hereby find that the recitals above are true and correct and are incorporated herein by reference.

SECTION 2: The Electric Utility Easements, attached hereto as Group <u>Exhibit A</u>, are approved. The Mayor is hereby authorized to execute, and the City Clerk is hereby authorized to attest upon the terms and conditions contained therein.

SECTION 3: The City Council finds that the customary practice of requiring a first and second reading of ordinances is not applicable or necessary in the case of this Ordinance, and a first reading preliminary to adoption hereof is hereby waived, and this Ordinance shall become effective upon its passage.

SECTION 4: The provisions and sections of this Ordinance shall be deemed to be separable, and the invalidity of any portion of this Ordinance shall not affect the validity of the remainder.

SECTION 5: All ordinances and parts of ordinances in conflict herewith are, to the extent of such conflict, hereby repealed.

SECTION 6: The City Clerk is hereby directed to publish this Ordinance in pamphlet form.

SECTION 7: This Ordinance shall be in full force and effect from and after its passage and approval, and publication as required by law.

Passed by the Mayor and the City Con, 2020.	ancil of the City of Rock Falls on the day	of
ATTEST:	Mayor	
City Clerk		
AYE	NAY	

Exhibit A

(attach electric utility easement)

GRANT OF EASEMENT

The City of Rock Falls, a municipal corporation, ("Grantor") in consideration of the sum of One Dollar and other valuable consideration, receipt of which is hereby acknowledged, hereby grant(s) and conveys to COMMONWEALTH EDISON COMPANY, an Illinois Corporation, (together with its licensees, successors and assigns, collectively, "Grantee"), an easement to construct, operate, repair, maintain, modify, reconstruct, replace, supplement, relocate and

remove, from time to time, poles, guys, anchors, wires, cables, fiber, conduits, manholes, transformers, pedestals, splice boxes, or other facilities used in connection with overhead and underground transmission and distribution of electricity, communications, sounds and signals (collectively, the "Facilities"), together with right of access to the same and the right, from time to time, to trim or remove trees, bushes, roots and saplings and to clear obstructions from the surface and subsurface as may be reasonably required incident to the grant herein given, in, over, under, across, along and upon the surface of property situated in Section 27, Township 21 North, Range 7, East of the Third Principal Meridian in Whiteside County, Illinois (the "Property"), further described below:

An Easement as legally described on the Exhibit "A" and as depicted the Exhibit "B", both Exhibits attached hereto and made a part hereof.

PROPERTY ADDRESSES: Former RR ROW, Rock Falls, IL 61071 P.I.N: 11-27-303-005

Except as specifically authorized herein, obstructions shall not be placed over the Facilities or in, upon or over the Easement Area without prior written consent of Grantee. After installation of any Facilities, the grade of the Property shall not be altered in a manner so as to interfere with the operation and maintenance thereof. Notwithstanding the foregoing, Grantee herein authorizes, approves and consents to Grantor's use of the Easement Area for contemplated recreational trail development, including but not limited to acts involving grading, paving (some form of bituminous surface), use of signage and all lighting deemed appropriate and/or necessary by Grantor. Prior to construction of any such improvements Grantor shall provide thirty (30) days notice to Grantee to allow for input and/or comment.

Complete the Appropriate Acknowledgments on Following Page Hereof

This instrument prepared by and when recorded, return to Michael Xenakis, 1701 Golf Rd, Rolling Meadows, Illinois 60008, on behalf of Commonwealth Edison Company.

The Grantor represents and warrants to the Grantees that Grantor is the true and lawful owner of the Property and has full right and power to grant and convey the rights conveyed herein.

The Easement is binding upon and shall inure to the benefits of the heirs, successors, assigns, and licensees of the parties hereto.

IN WITNESS WHEREOF, the Grantor, The City of Rock Falls, a municipal corporation, has caused this instrument to be executed on its behalf this _____ day of _____, 2020.

Ву:_____

(Authorized Representative)

Printed Name:

State Of _____ County Of _____

I, the undersigned, a Notary Public in and for the said County and State aforesaid, do hereby certify that ________, (Authorized Representative) of The City of Rock Falls, a municipal corporation, personally known to me to be the same persons whose names are subscribed to the foregoing instrument, appeared before me this day in person and acknowledged that he/she signed and delivered said instrument as their own free and voluntary act and as the free and voluntary act for the uses and purposes therein set forth;

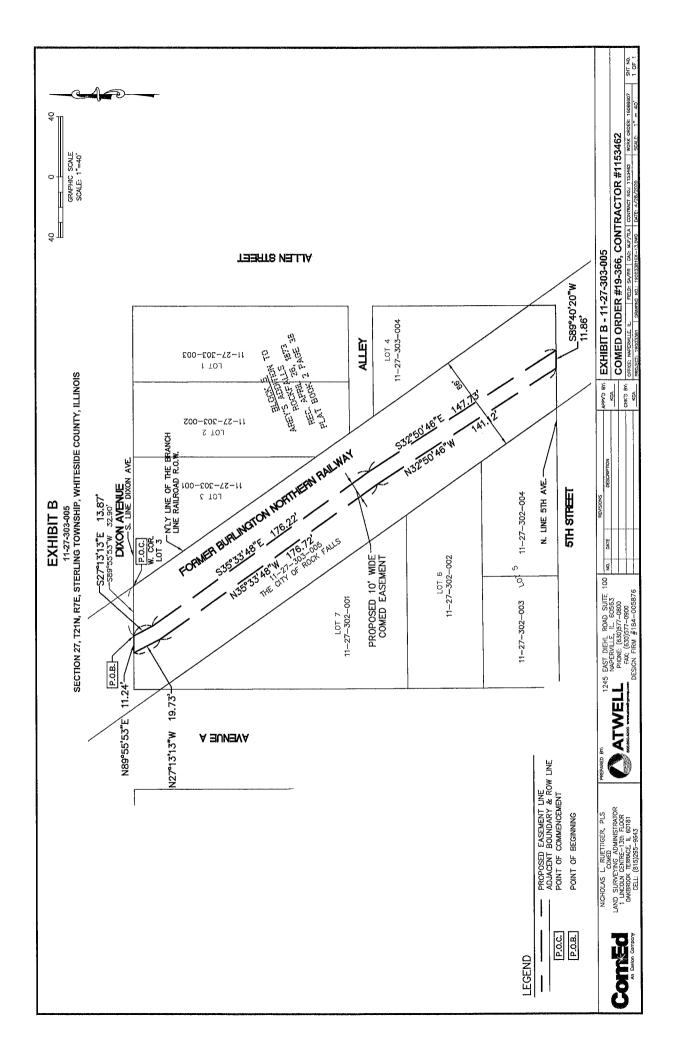
GIVEN under my hand and NOTARIAL SEAL this _____ day of _____, 2020.

Notary Public

THAT PART OF THE FOLLOWING DESCRIBED BRANCH LINE RIGHT OF WAY LYING WITHIN BLOCK 5 OF AREY'S ADDITION TO ROCK FALLS, ACCORDING TO THE PLAT THEREOF RECORDED IN PLAT BOOK 2 PAGE 38, WHITESIDE COUNTY, ILLINOIS, TO WIT:

RIGHT OF WAY IN THE NORTH HALF OF THE NORTHWEST QUARTER OF THE SOUTHWEST QUARTER OF SAID SECTION 27, BOUNDED ON THE SOUTH BY THE SOUTH LINE OF FIFTH STREET (FORMERLY PEARL STREET), AS PER THE RECORDED PLAT THEREOF AND BOUNDED ON THE NORTH BY THE NORTH LINE OF THE SOUTHWEST QUARTER OF SAID SECTION 27.

COMMENCING AT THE INTERSECTION OF THE NORTHERLY LINE OF SAID BRANCH LINE RAILROAD RIGHT OF WAY AND THE SOUTH LINE OF DIXON AVENUE, BEING THE WEST CORNER OF LOT 3 OF SAID BLOCK 5; THENCE SOUTH 89 DEGREES 55 MINUTES 53 SECONDS WEST 32.90 FEET ALONG SAID SOUTH LINE TO THE POINT OF BEGINNING; THENCE SOUTH 27 DEGREES 13 MINUTES 13 SECONDS EAST 13.87 FEET; THENCE SOUTH 35 DEGREES 33 MINUTES 48 SECONDS EAST 176.22 FEET; THENCE SOUTH 32 DEGREES 50 MINUTES 46 SECONDS EAST 147.73 FEET TO THE NORTH LINE OF SAID FIFTH STREET; THENCE SOUTH 89 DEGREES 40 MINUTES 20 SECONDS WEST 11.86 FEET ALONG SAID NORTH LINE; THENCE NORTH 32 DEGREES 50 MINUTES 46 SECONDS WEST 141.12 FEET; THENCE NORTH 35 DEGREES 33 MINUTES 48 SECONDS WEST 176.72 FEET; THENCE NORTH 27 DEGREES 13 MINUTES 13 SECONDS WEST 19.73 FEET TO THE SOUTH LINE OF SAID DIXON AVENUE; THENCE NORTH 89 DEGREES 55 MINUTES 53 SECONDS EAST 11.24 FEET ALONG SAID SOUTH LINE TO THE POINT OF BEGINNING.



GRANT OF EASEMENT

The City of Rock Falls, a municipal corporation, ("Grantor") in consideration of the sum of One Dollar and other valuable consideration, receipt of which is hereby acknowledged, hereby grant(s) and conveys to COMMONWEALTH EDISON COMPANY, an Illinois Corporation, (together with its licensees, successors and assigns, collectively, "Grantee"), an easement to construct, operate, repair, maintain, modify, reconstruct, replace, supplement, relocate and remove, from time to time poles, gu

remove, from time to time, poles, guys, anchors, wires, cables, fiber, conduits, manholes, transformers, pedestals, splice boxes, or other facilities used in connection with overhead and underground transmission and distribution of electricity, communications, sounds and signals (collectively, the "Facilities"), together with right of access to the same and the right, from time to time, to trim or remove trees, bushes, roots and saplings and to clear obstructions from the surface and subsurface as may be reasonably required incident to the grant herein given, in, over, under, across, along and upon the surface of property situated in Section 27, Township 21 North, Range 7, East of the Third Principal Meridian in Whiteside County, Illinois (the "Property"), further described below:

An Easement as legally described on the Exhibit "A" and as depicted the Exhibit "B", both Exhibits attached hereto and made a part hereof.

PROPERTY ADDRESSES: Former RR ROW, Rock Falls, IL 61071 P.I.N: 11-27-309-008

Except as specifically authorized herein, obstructions shall not be placed over the Facilities or in, upon or over the Easement Area without prior written consent of Grantee. After installation of any Facilities, the grade of the Property shall not be altered in a manner so as to interfere with the operation and maintenance thereof. Notwithstanding the foregoing, Grantee herein authorizes, approves and consents to Grantor's use of the Easement Area for contemplated recreational trail development, including but not limited to acts involving grading, paving (some form of bituminous surface), use of signage and all lighting deemed appropriate and/or necessary by Grantor. Prior to construction of any such improvements Grantor shall provide thirty (30) days notice to Grantee to allow for input and/or comment.

Complete the Appropriate Acknowledgments on Following Page Hereof

This instrument prepared by and when recorded, return to Michael Xenakis, 1701 Golf Rd, Rolling Meadows, Illinois 60008, on behalf of Commonwealth Edison Company.

The Grantor represents and warrants to the Grantees that Grantor is the true and lawful owner of the Property and has full right and power to grant and convey the rights conveyed herein.

The Easement is binding upon and shall inure to the benefits of the heirs, successors, assigns, and licensees of the parties hereto.

IN WITNESS WHEREOF, the Grantor, The City of Rock Falls, a municipal corporation, has caused this instrument to be executed on its behalf this _____ day of _____, 2020.

By:_____ (Authoriz

(Authorized Representative)

Printed Name:

State Of _____ County Of _____

I, the undersigned, a Notary Public in and for the said County and State aforesaid, do hereby certify that ________, (Authorized Representative) of The City of Rock Falls, a municipal corporation, personally known to me to be the same persons whose names are subscribed to the foregoing instrument, appeared before me this day in person and acknowledged that he/she signed and delivered said instrument as their own free and voluntary act and as the free and voluntary act for the uses and purposes therein set forth;

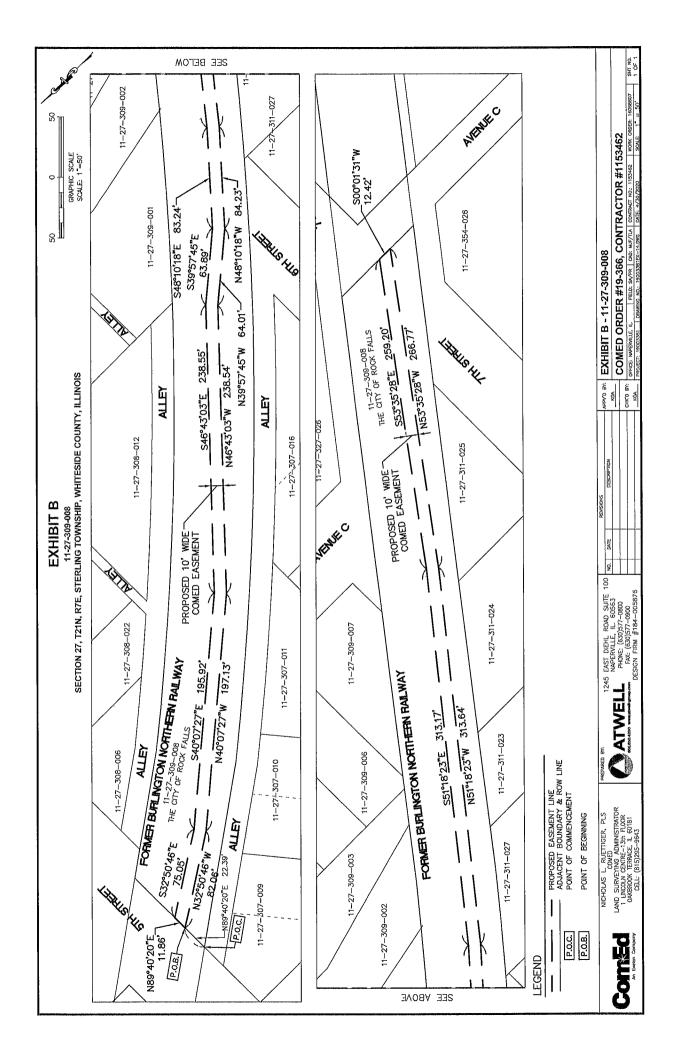
GIVEN under my hand and NOTARIAL SEAL this _____ day of _____, 2020.

Notary Public

THAT PART OF THE FOLLOWING DESCRIBED STRIP OF LAND LYING WEST OF THE WEST LINE OF AVENUE C IN THE CITY OF ROCK FALLS, TO WIT:

ALL THAT PORTION OF BNSF RAILWAY COMPANY'S (FORMERLY CHICAGO, BURLINGTON & QUINCY RAILROAD COMPANY) 66 FOOT WIDE EARLVILLE TO LYNDON, ILLINOIS BRANCH LINE, RIGHT OF WAY, NOW DISCONTINUED, BEING 33 FEET WIDE ON EACH SIDE OF SAID RAILWAY COMPANY'S MAIN TRACK CENTERLINE, AS ORIGINALLY LOCATED AND CONSTRUCTED UPON, OVER AND ACROSS THE SOUTHWEST QUARTER OF THE SOUTHEAST QUARTER, THE SOUTHEAST QUARTER OF THE SOUTHWEST QUARTER AND THE NORTH HALF OF THE SOUTHWEST QUARTER OF SECTION 27, TOWNSHIP 21 NORTH, RANGE 7 EAST OF THE 4TH PRINCIPAL MERIDIAN, IN THE CITY OF ROCK FALLS, WHITESIDE COUNTY, ILLINOIS, BOUNDED ON THE EAST BY THE CENTERLINE OF THE ILLINOIS AND MISSISSIPPI FEEDER CANAL (ALSO KNOWN AS HENNEPIN CANAL) AND BOUNDED ON THE NORTH BY THE SOUTH LINE OF FIFTH STREET (FORMERLY PEARL STREET), AS PER THE RECORDED PLAT THEREOF.

COMMENCING AT THE INTERSECTION OF THE SOUTH LINE OF FIFTH STREET AND THE WEST LINE OF SAID BNSF RAILWAY (FORMERLY CHICAGO, BURLINGTON & QUINCY RAILROAD COMPANY); THENCE NORTH 89 DEGREES 40 MINUTES 20 SECONDS EAST 22.39 FEET ALONG SAID SOUTH LINE TO THE POINT OF BEGINNING; THENCE CONTINUING NORTH 89 DEGREES 40 MINUTES 20 SECONDS EAST 11.86 FEET ALONG SAID SOUTH LINE; THENCE SOUTH 32 DEGREES 50 MINUTES 46 SECONDS EAST 75.05 FEET; THENCE SOUTH 40 DEGREES 07 MINUTES 27 SECONDS EAST 195.92 FEET; THENCE SOUTH 46 DEGREES 43 MINUTES 03 SECONDS EAST 238.55 FEET; THENCE SOUTH 39 DEGREES 57 MINUTES 45 SECONDS EAST 63.89 FEET; THENCE SOUTH 48 DEGREES 10 MINUTES 18 SECONDS EAST 83.24 FEET; THENCE SOUTH 51 DEGREES 18 MINUTES 23 SECONDS EAST 313.17 FEET; THENCE SOUTH 53 DEGREES 35 MINUTES 28 SECONDS EAST 259.20 FEET TO THE WEST LINE OF AVENUE C; THENCE SOUTH 00 DEGREES 01 MINUTES 31 SECONDS WEST 12.42 FEET ALONG SAID WEST LINE; THENCE NORTH 53 DEGREES 35 MINUTES 28 SECONDS WEST 266.77 FEET; THENCE NORTH 51 DEGREES 18 MINUTES 23 SECONDS WEST 313.64 FEET; THENCE NORTH 48 DEGREES 10 MINUTES 18 SECONDS WEST 84.23 FEET; THENCE NORTH 39 DEGREES 57 MINUTES 45 SECONDS WEST 64.01 FEET; THENCE NORTH 46 DEGREES 43 MINUTES 03 SECONDS WEST 238.54 FEET; THENCE NORTH 40 DEGREES 07 MINUTES 27 SECONDS WEST 197.13 FEET; THENCE NORTH 32 DEGREES 50 MINUTES 46 SECONDS WEST 82.06 FEET TO THE POINT OF BEGINNING.



GRANT OF EASEMENT

The City of Rock Falls, a municipal corporation, ("Grantor") in consideration of the sum of One Dollar and other valuable consideration, receipt of which is hereby acknowledged, hereby grant(s) and conveys to COMMONWEALTH EDISON COMPANY, an Illinois Corporation, (together with its licensees, successors and assigns, collectively, "Grantee"), an easement to construct, operate, repair, maintain, modify, reconstruct, replace, supplement, relocate and

remove, from time to time, poles, guys, anchors, wires, cables, fiber, conduits, manholes, transformers, pedestals, splice boxes, or other facilities used in connection with overhead and underground transmission and distribution of electricity, communications, sounds and signals (collectively, the "Facilities"), together with right of access to the same and the right, from time to time, to trim or remove trees, bushes, roots and saplings and to clear obstructions from the surface and subsurface as may be reasonably required incident to the grant herein given, in, over, under, across, along and upon the surface of property situated in Section 34, Township 21 North, Range 7, East of the Third Principal Meridian in Whiteside County, Illinois (the "Property"), further described below:

An Easement as legally described on the Exhibit "A" and as depicted the Exhibit "B", both Exhibits attached hereto and made a part hereof.

PROPERTY ADDRESSES: Former RR ROW, Rock Falls, IL 61071 P.I.N: 11-34-226-003

Except as specifically authorized herein, obstructions shall not be placed over the Facilities or in, upon or over the Easement Area without prior written consent of Grantee. After installation of any Facilities, the grade of the Property shall not be altered in a manner so as to interfere with the operation and maintenance thereof. Notwithstanding the foregoing, Grantee herein authorizes, approves and consents to Grantor's use of the Easement Area for contemplated recreational trail development, including but not limited to acts involving grading, paving (some form of bituminous surface), use of signage and all lighting deemed appropriate and/or necessary by Grantor. Prior to construction of any such improvements Grantor shall provide thirty (30) days notice to Grantee to allow for input and/or comment.

Complete the Appropriate Acknowledgments on Following Page Hereof

This instrument prepared by and when recorded, return to Michael Xenakis, 1701 Golf Rd, Rolling Meadows, Illinois 60008, on behalf of Commonwealth Edison Company.

The Grantor represents and warrants to the Grantees that Grantor is the true and lawful owner of the Property and has full right and power to grant and convey the rights conveyed herein.

The Easement is binding upon and shall inure to the benefits of the heirs, successors, assigns, and licensees of the parties hereto.

IN WITNESS WHEREOF, the Grantor, The City of Rock Falls, a municipal corporation, has caused this instrument to be executed on its behalf this _____ day of _____ 2020.

By:_____ (Authorize

(Authorized Representative)

Printed Name:

State Of _____ County Of _____

I, the undersigned, a Notary Public in and for the said County and State aforesaid, do hereby certify that _______, (Authorized Representative) of The City of Rock Falls, a municipal corporation, personally known to me to be the same persons whose names are subscribed to the foregoing instrument, appeared before me this day in person and acknowledged that he/she signed and delivered said instrument as their own free and voluntary act and as the free and voluntary act for the uses and purposes therein set forth;

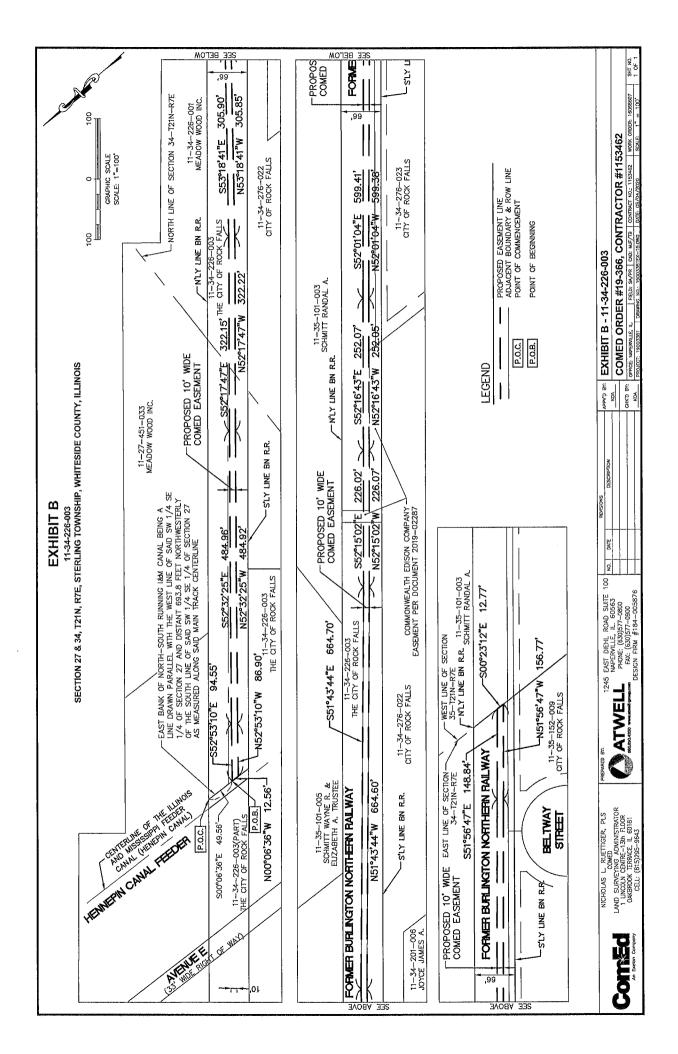
GIVEN under my hand and NOTARIAL SEAL this _____ day of _____, 2020.

Notary Public

THAT PART OF THE FOLLOWING LYING IN SECTION 34:

ALL THAT PORTION OF BURLINGTON NORTHERN RAILROAD COMPANY'S (FORMERLY CHICAGO, BURLINGTON & QUINCY RAILROAD COMPANY) 66.0 FOOT WIDE EARLVILLE TO LYNDON, ILLINOIS BRANCH LINE RIGHT OF WAY, NOW DISCONTINUED, BEING 33.0 FEET WIDE ON EACH SIDE OF SAID RAILROAD COMPANY'S MAIN TRACK CENTERLINE, AS ORIGINALLY LOCATED AND CONSTRUCTED UPON, OVER AND ACROSS THE SOUTHWEST QUARTER OF THE NORTHWEST QUARTER OF SECTION 35; THE NORTHEAST QUARTER OF THE SOUTHEAST QUARTER OF THE NORTHEAST QUARTER, THE NORTHEAST QUARTER OF THE NORTHEAST QUARTER AND THE NORTHWEST QUARTER OF THE NORTHEAST QUARTER OF SECTION 34; AND THE SOUTHWEST QUARTER OF THE SOUTHEAST QUARTER OF SECTION 27; ALL WITHIN TOWNSHIP 21 NORTH, RANGE 7 EAST OF THE FOURTH PRINCIPAL MERIDIAN, WHITESIDE COUNTY, ILLINOIS; BOUNDED BETWEEN A LINE DRAWN PARALLEL WITH AND DISTANT 33.0 FEET WESTERLY OF, AS MEASURED AT RIGHT ANGLES TO THE EAST LINE OF SAID SOUTHWEST QUARTER OF THE NORTHWEST QUARTER OF SECTION 35, AND THE EAST BANK OF THE NORTH-SOUTH RUNNING I&M CANAL, AS NOW LOCATED AND CONSTRUCTED; SAID EAST BANK OF I&M CANAL BEING A LINE DRAWN PARALLEL WITH THE WEST LINE OF SAID SOUTHWEST QUARTER OF THE SOUTHEAST QUARTER OF SECTION 27 AND DISTANT 693.8 FEET NORTHWESTERLY OF THE SOUTH LINE OF SAID SOUTHWEST QUARTER OF THE SOUTHEAST QUARTER OF SECTION 27 AS MEASURED ALONG SAID MAIN TRACK CENTERLINE; TO WIT:

COMMENCING AT THE INTERSECTION OF THE NORTH LINE OF SAID RAILWAY AND SAID EAST BANK OF CANAL; THENCE S00°06'36"E 49.56 FEET ALONG SAID EAST BANK TO THE POINT OF BEGINNING; THENCE S52°53'10"E 94.55 FEET; THENCE S52°32'25"E 484.96 FEET; THENCE S52°17'47"E 322.15 FEET; THENCE S53°18'41"E 305.90 FEET; THENCE S51°43"44'E 664.70 FEET; THENCE S52°15'02"E 226.02 FEET; THENCE S52°16'43"E 252.07 FEET; THENCE S52°01'04"E 599.41 FEET; THENCE S51°56'47"E 148.84 FEET TO THE WEST LINE OF SAID SECTION 35; THENCE S00°23'12"E 12.77 FEET ALONG SAID WEST LINE; THENCE N51°56'47"W 156.77 FEET; THENCE N52°01'04"W 599.38 FEET; THENCE N52°16'43"W 252.05 FEET; THENCE N52°15'02"W 226.07 FEET; THENCE N51°43'44"W 664.60 FEET; THENCE N53°18'41"W 305.85 FEET; THENCE N52°17'47"W 322.22 FEET; THENCE N52°32'25"W 484.92 FEET; THENCE N52°53'10"W 86.90 FEET TO SAID EAST BANK OF CANAL; THENCE N00°06'36"W 12.56 FEET ALONG SAID EAST BANK TO THE POINT OF BEGINNING.



GRANT OF EASEMENT

The City of Rock Falls, a municipal corporation, ("Grantor") in consideration of the sum of One Dollar and other valuable consideration, receipt of which is hereby acknowledged, hereby grant(s) and conveys to COMMONWEALTH EDISON COMPANY, an Illinois Corporation, (together with its licensees, successors and assigns, collectively, "Grantee"), an easement to construct, operate, repair, maintain, modify, reconstruct, replace, supplement, relocate and remove from time to time poles gu

remove, from time to time, poles, guys, anchors, wires, cables, fiber, conduits, manholes, transformers, pedestals, splice boxes, or other facilities used in connection with overhead and underground transmission and distribution of electricity, communications, sounds and signals (collectively, the "Facilities"), together with right of access to the same and the right, from time to time, to trim or remove trees, bushes, roots and saplings and to clear obstructions from the surface and subsurface as may be reasonably required incident to the grant herein given, in, over, under, across, along and upon the surface of property situated in Section 27, Township 21 North, Range 7, East of the Third Principal Meridian in Whiteside County, Illinois (the "Property"), further described below:

An Easement as legally described on the Exhibit "A" and as depicted the Exhibit "B", both Exhibits attached hereto and made a part hereof.

PROPERTY ADDRESSES: Former RR ROW, Rock Falls, IL 61071 P.I.N: 11-27-378-004

Except as specifically authorized herein, obstructions shall not be placed over the Facilities or in, upon or over the Easement Area without prior written consent of Grantee. After installation of any Facilities, the grade of the Property shall not be altered in a manner so as to interfere with the operation and maintenance thereof. Notwithstanding the foregoing, Grantee herein authorizes, approves and consents to Grantor's use of the Easement Area for contemplated recreational trail development, including but not limited to acts involving grading, paving (some form of bituminous surface), use of signage and all lighting deemed appropriate and/or necessary by Grantor. Prior to construction of any such improvements Grantor shall provide thirty (30) days notice to Grantee to allow for input and/or comment.

Complete the Appropriate Acknowledgments on Following Page Hereof

This instrument prepared by and when recorded, return to Michael Xenakis, 1701 Golf Rd, Rolling Meadows, Illinois 60008, on behalf of Commonwealth Edison Company.

The Grantor represents and warrants to the Grantees that Grantor is the true and lawful owner of the Property and has full right and power to grant and convey the rights conveyed herein.

The Easement is binding upon and shall inure to the benefits of the heirs, successors, assigns, and licensees of the parties hereto.

IN WITNESS WHEREOF, the Grantor, The City of Rock Falls, a municipal corporation, has caused this instrument to be executed on its behalf this _____ day of _____ 2020.

By:_____ (Authorized Representative)

Printed Name:

State Of _____ County Of _____

I, the undersigned, a Notary Public in and for the said County and State aforesaid, do hereby certify that ________, (Authorized Representative) of The City of Rock Falls, a municipal corporation, personally known to me to be the same persons whose names are subscribed to the foregoing instrument, appeared before me this day in person and acknowledged that he/she signed and delivered said instrument as their own free and voluntary act and as the free and voluntary act for the uses and purposes therein set forth;

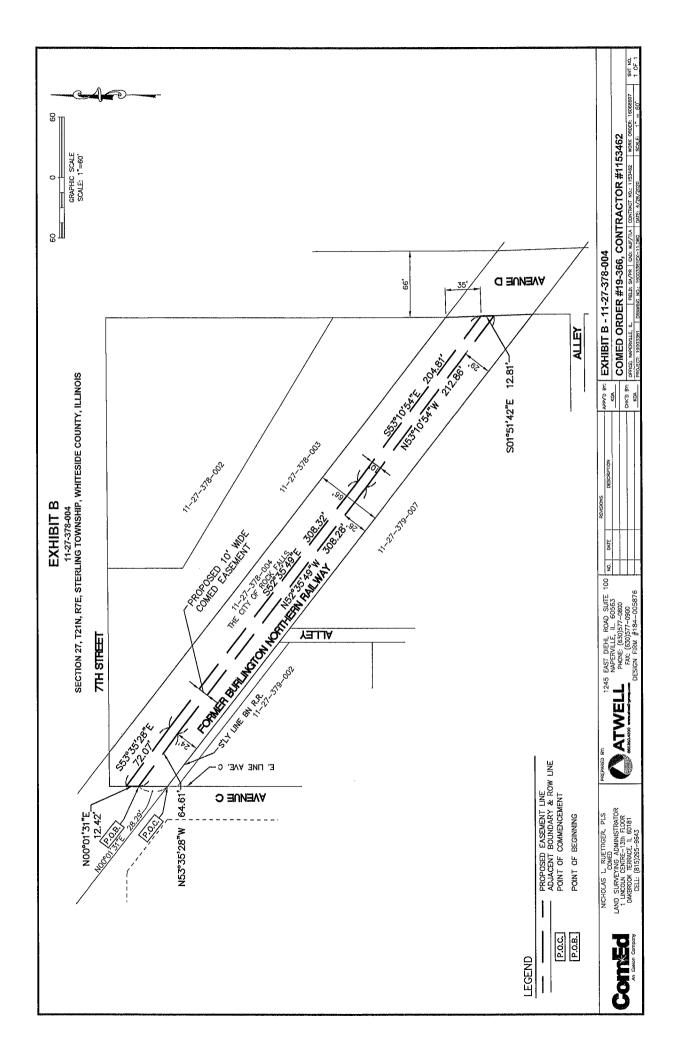
GIVEN under my hand and NOTARIAL SEAL this _____ day of _____, 2020.

Notary Public

THAT PART OF THE FOLLOWING DESCRIBED STRIP OF LAND LYING WEST OF THE WEST LINE OF AVENUE D, SOUTH OF THE SOUTH LINE OF E. 7TH ST., AND EAST OF THE EAST LINE OF AVENUE C IN THE CITY OF ROCK FALLS, TO WIT:

THAT PORTION OF BNSF RAILWAY COMPANY'S (FORMERLY CHICAGO, BURLINGTON & QUINCY RAILROAD COMPANY) 66 FOOT WIDE EARLVILLE TO LYNDON, ILLINOIS BRANCH LINE, RIGHT OF WAY, NOW DISCONTINUED, BEING 33 FEET WIDE ON EACH SIDE OF SAID RAILWAY COMPANY'S MAIN TRACK CENTERLINE, AS ORIGINALLY LOCATED AND CONSTRUCTED UPON, OVER AND ACROSS THE SOUTHWEST QUARTER OF THE SOUTHEAST QUARTER, THE SOUTHEAST QUARTER OF THE SOUTHWEST QUARTER AND THE NORTH HALF OF THE SOUTHWEST QUARTER OF SECTION 27, TOWNSHIP 21 NORTH, RANGE 7 EAST OF THE 4TH PRINCIPAL MERIDIAN, IN THE CITY OF ROCK FALLS, WHITESIDE COUNTY, ILLINOIS, BOUNDED ON THE EAST BY THE CENTERLINE OF THE ILLINOIS AND MISSISSIPPI FEEDER CANAL (ALSO KNOWN AS HENNEPIN CANAL) AND BOUNDED ON THE NORTH BY THE SOUTH LINE OF FIFTH STREET (FORMERLY PEARL STREET), AS PER THE RECORDED PLAT THEREOF.

COMMENCING AT THE INTERSECTION OF THE SOUTH LINE OF SAID RAILWAY AND THE EAST LINE OF SAID AVENUE C; THENCE NORTH 00 DEGREES 01 MINUTES 31 SECONDS EAST 28.29 FEET ALONG THE EAST LINE OF SAID AVENUE C TO THE POINT OF BEGINNING; THENCE CONTINUING NORTH 00 DEGREES 01 MINUTES 31 SECONDS EAST 12.42 FEET ALONG THE EAST LINE OF SAID AVENUE C; THENCE SOUTH 53 DEGREES 35 MINUTES 28 SECONDS EAST 72.07 FEET; THENCE SOUTH 52 DEGREES 35 MINUTES 49 SECONDS EAST 308.32 FEET; THENCE SOUTH 53 DEGREES 10 MINUTES 54 SECONDS EAST 204.81 FEET TO THE WEST LINE OF SAID AVENUE D; THENCE SOUTH 01 DEGREES 51 MINUTES 42 SECONDS EAST 12.81 FEET ALONG THE WEST LINE OF SAID AVENUE D; THENCE NORTH 53 DEGREES 10 MINUTES 54 SECONDS WEST 212.86 FEET; THENCE NORTH 52 DEGREES 35 MINUTES 49 SECONDS WEST 308.28 FEET; THENCE NORTH 53 DEGREES 35 MINUTES 28 SECONDS WEST 64.61 FEET TO THE POINT OF BEGINNING.



GRANT OF EASEMENT

The City of Rock Falls, a municipal corporation, ("Grantor") in consideration of the sum of One Dollar and other valuable consideration, receipt of which is hereby acknowledged, hereby grant(s) and conveys to COMMONWEALTH EDISON COMPANY, an Illinois Corporation, (together with its licensees, successors and assigns, collectively, "Grantee"), an easement to construct, operate, repair, maintain, modify, reconstruct, replace, supplement, relocate and remove, from time to time, poles, gu

remove, from time to time, poles, guys, anchors, wires, cables, fiber, conduits, manholes, transformers, pedestals, splice boxes, or other facilities used in connection with overhead and underground transmission and distribution of electricity, communications, sounds and signals (collectively, the "Facilities"), together with right of access to the same and the right, from time to time, to trim or remove trees, bushes, roots and saplings and to clear obstructions from the surface and subsurface as may be reasonably required incident to the grant herein given, in, over, under, across, along and upon the surface of property situated in Sections 27 & 34, Township 21 North, Range 7, East of the Third Principal Meridian in Whiteside County, Illinois (the "Property"), further described below:

An Easement as legally described on the Exhibit "A" and as depicted the Exhibit "B", both Exhibits attached hereto and made a part hereof.

PROPERTY ADDRESSES: Former RR ROW, Rock Falls, IL 61071 P.I.N: 11-27-384-002 (pt); 11-34-226-003 (pt)

Except as specifically authorized herein, obstructions shall not be placed over the Facilities or in, upon or over the Easement Area without prior written consent of Grantee. After installation of any Facilities, the grade of the Property shall not be altered in a manner so as to interfere with the operation and maintenance thereof. Notwithstanding the foregoing, Grantee herein authorizes, approves and consents to Grantor's use of the Easement Area for contemplated recreational trail development, including but not limited to acts involving grading, paving (some form of bituminous surface), use of signage and all lighting deemed appropriate and/or necessary by Grantor. Prior to construction of any such improvements Grantor shall provide thirty (30) days notice to Grantee to allow for input and/or comment.

Complete the Appropriate Acknowledgments on Following Page Hereof

This instrument prepared by and when recorded, return to Michael Xenakis, 1701 Golf Rd, Rolling Meadows, Illinois 60008, on behalf of Commonwealth Edison Company.

The Grantor represents and warrants to the Grantees that Grantor is the true and lawful owner of the Property and has full right and power to grant and convey the rights conveyed herein. The Easement is binding upon and shall inure to the benefits of the heirs, successors, assigns, and licensees of the parties hereto. IN WITNESS WHEREOF, the Grantor, The City of Rock Falls, a municipal corporation, has caused this instrument to be executed on its behalf this _____ day of _____, 2020. Ву:_____ (Authorized Representative) Printed Name: State Of _____ County Of _____ State Of I, the undersigned, a Notary Public in and for the said County and State aforesaid, do hereby certify that , (Authorized Representative) of The City of Rock Falls, a municipal corporation, personally known to me to be the same persons whose names are subscribed to the foregoing instrument, appeared before me this day in person and acknowledged that he/she signed and delivered said instrument as their own free and voluntary act and as the free and voluntary act for the uses and purposes therein

GIVEN under my hand and NOTARIAL SEAL this _____ day of _____, 2020.

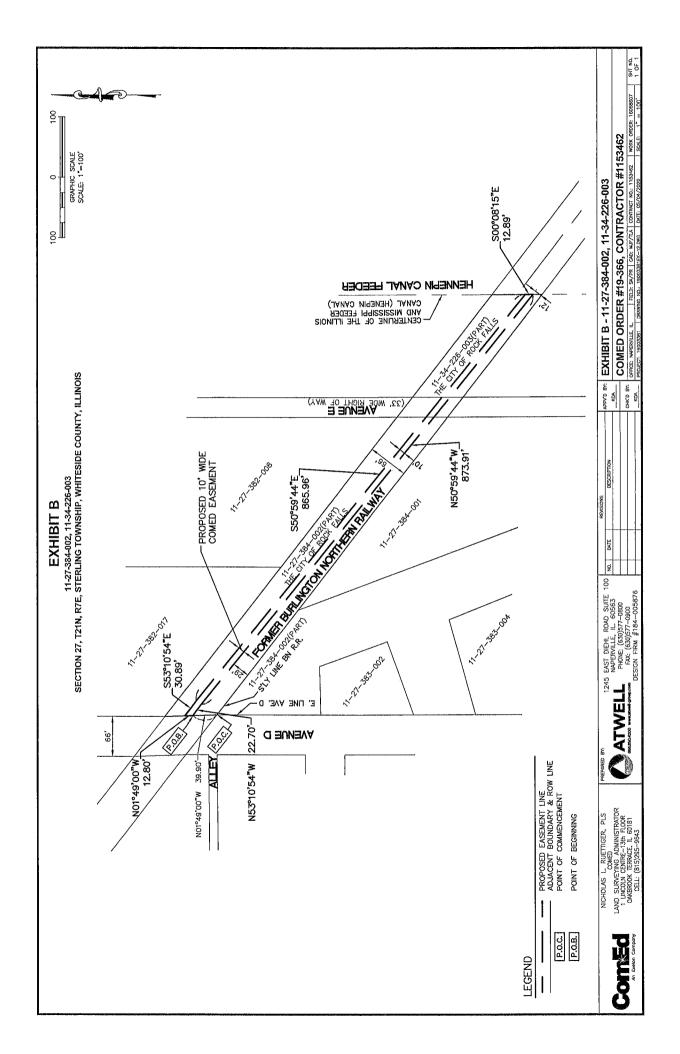
set forth;

Notary Public

THAT PART OF THE FOLLOWING DESCRIBED STRIP OF LAND LYING EAST OF THE EAST LINE OF AVENUE D IN THE CITY OF ROCK FALLS, TO WIT:

THAT PORTION OF BNSF RAILWAY COMPANY'S (FORMERLY CHICAGO, BURLINGTON & QUINCY RAILROAD COMPANY) 66 FOOT WIDE EARLVILLE TO LYNDON, ILLINOIS BRANCH LINE RIGHT OF WAY, NOW DISCONTINUED, BEING 33 FEET WIDE ON EACH SIDE OF SAID RAILWAY COMPANY'S MAIN TRACK CENTERLINE, AS ORIGINALLY LOCATED AND CONSTRUCTED UPON, OVER AND ACROSS THE SOUTHWEST QUARTER OF THE SOUTHEAST QUARTER, THE SOUTHEAST QUARTER OF THE SOUTHWEST QUARTER AND THE NORTH HALF OF THE SOUTHWEST QUARTER OF SECTION 27, TOWNSHIP 21 NORTH, RANGE 7 EAST OF THE 4TH PRINCIPAL MERIDIAN, IN THE CITY OF ROCK FALLS, WHITESIDE COUNTY, ILLINOIS, BOUNDED ON THE EAST BY THE CENTERLINE OF THE ILLINOIS AND MISSISSIPPI FEEDER CANAL (ALSO KNOWN AS HENEPIN CANAL) AND BOUNDED ON THE NORTH BY THE SOUTH LINE OF FIFTH STREET (FORMERLY PEARL STREET), AS PER THE RECORDED PLAT THEREOF.

COMMENCING AT THE INTERSECTION OF THE SOUTH LINE OF SAID RAILWAY AND THE EAST LINE OF SAID AVENUE D; THENCE NORTH 01 DEGREES 49 MINUTES 00 SECONDS WEST 39.90 FEET ALONG THE EAST LINE OF SAID AVENUE D; THENCE CONTINUING NORTH 01 DEGREES 49 MINUTES 00 SECONDS WEST 12.80 FEET ALONG SAID EAST LINE; THENCE SOUTH 53 DEGREES 10 MINUTES 54 SECONDS EAST 30.89 FEET; THENCE SOUTH 50 DEGREES 59 MINUTES 44 SECONDS EAST 865.96 FEET TO THE CENTERLINE OF SAID CANAL; THENCE SOUTH 00 DEGREES 08 MINUTES 15 SECONDS EAST 12.89 FEET ALONG SAID CENTERLINE; THENCE NORTH 50 DEGREES 59 MINUTES 44 SECONDS WEST 873.91 FEET; THENCE NORTH 53 DEGREES 10 MINUTES 54 SECONDS WEST 22.70 FEET TO THE POINT OF BEGINNING.



CITY OF ROCK FALLS

ORDINANCE NO.

ORDINANCE AUTHORIZING THE PUBLICATION OF NOTICE OF THE INVITATION TO BID FOR THE SALE OF REAL PROPERTY 710 ½ AVENUE A, ROCK FALLS, IL 61071 PIN #11-27-310-015

ADOPTED BY THE

CITY COUNCIL

OF THE

CITY OF ROCK FALLS

THIS 5TH DAY OF JANUARY, 2021

Published in pamphlet form by authority of the City Council of the City of Rock Falls, Illinois, this 5th day of January, 2021.

ORDINANCE NO.

ORDINANCE AUTHORIZING THE PUBLICATION OF NOTICE OF THE INVITATION TO BID FOR THE SALE OF REAL PROPERTY 710 ½ AVENUE A, ROCK FALLS, IL 61071 PIN #11-27-310-015

WHEREAS, pursuant to Section 11-76-1 of the Illinois Municipal Code (65 ILCS 5/1-1 et. seq.), the corporate authorities of a municipality may by ordinance authorize the sale of real property owned by the municipality; and

WHEREAS, the City of Rock Falls, Whiteside County, Illinois (the "City") holds fee simple title to the real property commonly known as 710 ½ Avenue A, Rock Falls, Illinois 61071, and being more particularly described on Exhibit A, attached hereto (the "Real Property"); and

WHEREAS, the Mayor and City Council of the City (collectively, the "Corporate Authorities") have reviewed the needs of the City with reference to the Real Property and has made a careful study of said needs; and

WHEREAS, the Corporate Authorities are of the opinion that the Real Property is no longer necessary, appropriate, required for the use of, profitable to, or in the best interests of the City; and

WHEREAS, the Corporate Authorities have determined that it is in the best interests of the City that the Real Property be sold.

NOW, THEREFORE, BE IT ORDAINED, by the Mayor and City Council of the City of Rock Falls, Whiteside County, Illinois as follows:

SECTION 1: The preambles to this Ordinance are true and correct and are hereby incorporated into this Section 1 as if more fully set forth herein.

SECTION 2: The City Clerk is directed to publish in the Sauk Valley News, a daily newspaper published within the City, a notice in the form as shown on <u>Exhibit B</u>, attached hereto, at least once a week for three (3) successive weeks, with the first publication to be not less than thirty (30) days before January 5, 2021, seeking and advertising bids for the purchase of the Real Property. The notice shall state that all bids be submitted to the City Clerk's Office and that said bids will be accepted from the date of publication until 2:00 P.M. on January 5, 2021. All bids will be made in the form as required and specified in the notice. All of the terms and conditions of the notice shall apply to and govern the rights of the City with respect to bids so received.

SECTION 3: The bid opening shall be at a regular meeting of the City Council at City Hall, Rock Falls, Illinois at 6:30 p.m. on January 5, 2021. A formal real estate contract shall be executed by the successful bidder at the time the Corporate Authorities award the bid to the bid deemed to be in the best interests of the City. The real estate contract shall then be signed by the

Mayor and City Clerk, the form of which contract will be available to bidders prior to the submission of bids.

SECTION 4: The Real Property is currently a vacant lot zoned R-2 under the City's Zoning Ordinance. The successful bidder shall agree to accept the Real Property in "as-is" condition. The City expressly disclaims any warranties, express or implied, relating in any way to the Real Property, including but not limited to any warranty relating to the environmental condition of the Real Property.

SECTION 5: The sale shall be subject to final approval of the price and other contract terms by the Corporate Authorities and shall not be completed and consummated without its approval.

SECTION 6: The Corporate Authorities reserve the right to reject any and all bids and to waive any and all informalities or irregularities in the bidding.

SECTION 7: The Corporate Authorities find that the customary practice of requiring a first and second reading of ordinances is not applicable or necessary in this case, and that this Ordinance shall become effective upon its passage.

SECTION 8: If any section, paragraph, or provision of this Ordinance shall be held to be invalid or unenforceable for any reason, the invalidity or unenforceability of such section, paragraph, or provision shall not affect any of the remaining provisions of this Ordinance.

SECTION 9: All ordinances, resolutions, motions, or parts thereof in conflict herewith and the same are hereby repealed.

SECTION 11: This Ordinance shall be in full force and effect upon its adoption, approval, and publication as required by law.

Approved this 17th day of November, 2020.

Mayor

ATTEST:

City Clerk

AYE	NAY
· · · · · · · · · · · · · · · · · · ·	

EXHIBIT A

PROPERTY LOCATED AT: 710 ½ Avenue A, Rock Falls, Illinois 61071

The South Half of Lot 6 in Block 8 of Arey's Addition to the City of Rock Falls, Whiteside County, Illinois; according to the Plat thereof recorded October 30, 1952 in Plat Book 9, page 20.

Commonly known as: 710 Ave A, Rock Falls, Illinois 61071

R-2

PIN #11-27-310-015

TERMS OF SALE:

Cash sale only/As is condition

ZONING:

USE:

Residential (Vacant Lot)

EXHIBIT B

(attach public notice form)

NOTICE OF SALE

Of Property Owned by City of Rock Falls and Invitation to Bid Thereon

PLEASE TAKE NOTICE THAT the corporate authorities of the City of Rock Falls will receive individual sealed bids for the purchase, under the successful bid, of the fee simple interest in the following three described real properties:

The South Half of Lot 6 in Block 8 of Arey's Addition to the City of Rock Falls, Whiteside County, Illinois; according to the Plat thereof recorded October 30, 1952 in Plat Book 9, page 20.

Commonly known as: 710 Ave A, Rock Falls, Illinois 61071

PIN #11-27-310-015

which property is generally located at 710 ½ Avenue A, Rock Falls, IL 61071. The Property is vacant land and is zoned R-2 under the City's Zoning Ordinance.

Lot 12 in Block 1 in William F Flocks Subdivision of Section 33, Township 21 North, Range 7 East of the 4th P.M., Situated in the County of Whiteside and the State of Illinois.

Commonly known as: 614 3rd Avenue, Rock Falls, Illinois 61071

PIN #11-28-436-020

which property is generally located at 614 3rd Avenue, Rock Falls, IL 61071. The Property is vacant land and is zoned R-2 under the City's Zoning Ordinance.

Lot 12 in Block 1 in William F Flocks Subdivision of Section 33, Township 21 North, Range 7 East of the 4th P.M., Situated in the County of Whiteside and the State of Illinois.

Commonly known as: 1015 9th Avenue, Rock Falls, Illinois 61071

PIN #11-33-128-008

which property is generally located at 1015 9th Avenue, Rock Falls, IL 61071. The Property is vacant land and is zoned R-2 under the City's Zoning Ordinance.

Sealed bids for the purchase of the aforesaid interest in the Properties are hereby invited and will be received by the Rock Falls at the City of Rock Falls Business Office, 603 West 10th Street, Rock Falls, Illinois, 61071 between the hours of 8:00 A.M. and 5:00 P.M., and until 2:00 P.M. on the date specified for the opening of bids. Said proposals shall be addressed to:

City of Rock Falls Business Office 603 West 10th Street Rock Falls, IL 61071

and shall bear the legend "PROPOSAL - SALE OF REAL ESTATE" and the name and address of the bidder.

All bids received will be publicly opened and read aloud on January 5, 2021 at the regularly scheduled Rock Falls City Council meeting.

A contract may be awarded to the bid found to be in the best interests of the City of Rock Falls. The City reserves the right to reject any and all bids and to waive any informalities or irregularities in the bidding. The City further reserves the right to review and study any and all bids and to make a contract award within thirty (30) days after the bids have been opened and publicly read. All bids received shall be signed by the bidder, shall be in the form of the bid documents as provided for herein, and each such bid shall constitute an offer to the City to purchase the Property, which offer shall be irrevocable and remain open for a period of not less than thirty (30) days following the opening on January 5, 2021.

The contract awarded to the successful bidder, if any, requires payment in full at the date of closing. The contract further provides that the sale of the Property is on an "as is" basis with no warranties, express or implied, relating in any way to the Property. The City shall have no obligation under the contract to furnish the successful bidder with a commitment for title insurance showing merchantable title in the City. The successful bidder may elect to purchase such commitment and other title work as may be necessary to show merchantable title in the City prior to the closing date at his, her or its sole cost, including the costs of issuing an owner's policy. The successful bidder, if any, will be required to enter into the described contract with the City of Rock Falls. Nothing in this notice shall constitute a waiver or alteration of all or any portion of the described contract.

The property will be made available for public inspection by appointment only. To make an appointment for inspection contact the Rock Falls Building Department at 815-622-1108.

Copies of the bidding documents, including the contract for the purchase of the Property may be obtained at the office of the Building Official of the City of Rock Falls.

Michelle Conklin, Deputy City Clerk City of Rock Falls

CITY OF ROCK FALLS

ORDINANCE NO.

ORDINANCE AUTHORIZING THE PUBLICATION OF NOTICE OF THE INVITATION TO BID FOR THE SALE OF REAL PROPERTY 1015 9TH AVENUE, ROCK FALLS, IL 61071 PIN #11-33-128-008

ADOPTED BY THE

CITY COUNCIL

OF THE

CITY OF ROCK FALLS

THIS 5TH DAY OF JANUARY, 2021

Published in pamphlet form by authority of the City Council of the City of Rock Falls, Illinois, this 5th day of January, 2021.

ORDINANCE NO.

ORDINANCE AUTHORIZING THE PUBLICATION OF NOTICE OF THE INVITATION TO BID FOR THE SALE OF REAL PROPERTY 1015 9TH AVENUE, ROCK FALLS, IL 61071 PIN #11-33-128-008

WHEREAS, pursuant to Section 11-76-1 of the Illinois Municipal Code (65 ILCS 5/1-1 et. seq.), the corporate authorities of a municipality may by ordinance authorize the sale of real property owned by the municipality; and

WHEREAS, the City of Rock Falls, Whiteside County, Illinois (the "City") holds fee simple title to the real property commonly known as 1015 9th Avenue, Rock Falls, Illinois 61071, and being more particularly described on <u>Exhibit A</u>, attached hereto (the "Real Property"); and

WHEREAS, the Mayor and City Council of the City (collectively, the "Corporate Authorities") have reviewed the needs of the City with reference to the Real Property and has made a careful study of said needs; and

WHEREAS, the Corporate Authorities are of the opinion that the Real Property is no longer necessary, appropriate, required for the use of, profitable to, or in the best interests of the City; and

WHEREAS, the Corporate Authorities have determined that it is in the best interests of the City that the Real Property be sold.

NOW, THEREFORE, BE IT ORDAINED, by the Mayor and City Council of the City of Rock Falls, Whiteside County, Illinois as follows:

SECTION 1: The preambles to this Ordinance are true and correct and are hereby incorporated into this Section 1 as if more fully set forth herein.

SECTION 2: The City Clerk is directed to publish in the Sauk Valley News, a daily newspaper published within the City, a notice in the form as shown on <u>Exhibit B</u>, attached hereto, at least once a week for three (3) successive weeks, with the first publication to be not less than thirty (30) days before January 5, 2021 seeking and advertising bids for the purchase of the Real Property. The notice shall state that all bids be submitted to the City Clerk's Office and that said bids will be accepted from the date of publication until 2:00 P.M. on January 5, 2021. All bids will be made in the form as required and specified in the notice. All of the terms and conditions of the notice shall apply to and govern the rights of the City with respect to bids so received.

SECTION 3: The bid opening shall be at a regular meeting of the City Council at City Hall, Rock Falls, Illinois at 6:30 p.m. on January 5, 2021. A formal real estate contract shall be executed by the successful bidder at the time the Corporate Authorities award the bid to the bid deemed to be in the best interests of the City. The real estate contract shall then be signed by the

Mayor and City Clerk, the form of which contract will be available to bidders prior to the submission of bids.

SECTION 4: The Real Property is currently a vacant lot zoned R-2 under the City's Zoning Ordinance. The successful bidder shall agree to accept the Real Property in "as-is" condition. The City expressly disclaims any warranties, express or implied, relating in any way to the Real Property, including but not limited to any warranty relating to the environmental condition of the Real Property.

SECTION 5: The sale shall be subject to final approval of the price and other contract terms by the Corporate Authorities and shall not be completed and consummated without its approval.

SECTION 6: The Corporate Authorities reserve the right to reject any and all bids and to waive any and all informalities or irregularities in the bidding.

SECTION 7: The Corporate Authorities find that the customary practice of requiring a first and second reading of ordinances is not applicable or necessary in this case, and that this Ordinance shall become effective upon its passage.

SECTION 8: If any section, paragraph, or provision of this Ordinance shall be held to be invalid or unenforceable for any reason, the invalidity or unenforceability of such section, paragraph, or provision shall not affect any of the remaining provisions of this Ordinance.

SECTION 9: All ordinances, resolutions, motions, or parts thereof in conflict herewith and the same are hereby repealed.

SECTION 11: This Ordinance shall be in full force and effect upon its adoption, approval, and publication as required by law.

Approved this 17th day of November, 2020.

Mayor

ATTEST:

City Clerk

AYE	NAY

EXHIBIT A

PROPERTY LOCATED AT: 1015 9th Avenue, Rock Falls, IL 61071

Lot 12 in Block 1 in William F Flocks Subdivision of Section 33, Township 21 North, Range 7 East of the 4th P.M., Situated in the County of Whiteside and the State of Illinois.

Commonly known as: 1015 9th Avenue, Rock Falls, IL 61071

PIN #11-33-128-008

TERMS OF SALE:Cash sale only/As is conditionZONING:R-2USE:Residential (Vacant Lot)

5

EXHIBIT B

(attach public notice form)

NOTICE OF SALE

Of Property Owned by City of Rock Falls and Invitation to Bid Thereon

PLEASE TAKE NOTICE THAT the corporate authorities of the City of Rock Falls will receive individual sealed bids for the purchase, under the successful bid, of the fee simple interest in the following three described real properties:

The South Half of Lot 6 in Block 8 of Arey's Addition to the City of Rock Falls, Whiteside County, Illinois; according to the Plat thereof recorded October 30, 1952 in Plat Book 9, page 20.

Commonly known as: 710 Ave A, Rock Falls, Illinois 61071

PIN #11-27-310-015

which property is generally located at 710 ½ Avenue A, Rock Falls, IL 61071. The Property is vacant land and is zoned R-2 under the City's Zoning Ordinance.

Lot 12 in Block 1 in William F Flocks Subdivision of Section 33, Township 21 North, Range 7 East of the 4th P.M., Situated in the County of Whiteside and the State of Illinois.

Commonly known as: 614 3rd Avenue, Rock Falls, Illinois 61071

PIN #11-28-436-020

which property is generally located at 614 3rd Avenue, Rock Falls, IL 61071. The Property is vacant land and is zoned R-2 under the City's Zoning Ordinance.

Lot 12 in Block 1 in William F Flocks Subdivision of Section 33, Township 21 North, Range 7 East of the 4th P.M., Situated in the County of Whiteside and the State of Illinois.

Commonly known as: 1015 9th Avenue, Rock Falls, Illinois 61071

PIN #11-33-128-008

which property is generally located at 1015 9th Avenue, Rock Falls, IL 61071. The Property is vacant land and is zoned R-2 under the City's Zoning Ordinance.

Sealed bids for the purchase of the aforesaid interest in the Properties are hereby invited and will be received by the Rock Falls at the City of Rock Falls Business Office, 603 West 10th Street, Rock Falls, Illinois, 61071 between the hours of 8:00 A.M. and 5:00 P.M., and until 2:00 P.M. on the date specified for the opening of bids. Said proposals shall be addressed to:

City of Rock Falls Business Office 603 West 10th Street Rock Falls, IL 61071

and shall bear the legend "PROPOSAL - SALE OF REAL ESTATE" and the name and address of the bidder.

All bids received will be publicly opened and read aloud on January 5, 2021 at the regularly scheduled Rock Falls City Council meeting.

A contract may be awarded to the bid found to be in the best interests of the City of Rock Falls. The City reserves the right to reject any and all bids and to waive any informalities or irregularities in the bidding. The City further reserves the right to review and study any and all bids and to make a contract award within thirty (30) days after the bids have been opened and publicly read. All bids received shall be signed by the bidder, shall be in the form of the bid documents as provided for herein, and each such bid shall constitute an offer to the City to purchase the Property, which offer shall be irrevocable and remain open for a period of not less than thirty (30) days following the opening on January 5, 2021.

The contract awarded to the successful bidder, if any, requires payment in full at the date of closing. The contract further provides that the sale of the Property is on an "as is" basis with no warranties, express or implied, relating in any way to the Property. The City shall have no obligation under the contract to furnish the successful bidder with a commitment for title insurance showing merchantable title in the City. The successful bidder may elect to purchase such commitment and other title work as may be necessary to show merchantable title in the City prior to the closing date at his, her or its sole cost, including the costs of issuing an owner's policy. The successful bidder, if any, will be required to enter into the described contract with the City of Rock Falls. Nothing in this notice shall constitute a waiver or alteration of all or any portion of the described contract.

The property will be made available for public inspection by appointment only. To make an appointment for inspection contact the Rock Falls Building Department at 815-622-1108.

Copies of the bidding documents, including the contract for the purchase of the Property may be obtained at the office of the Building Official of the City of Rock Falls.

Michelle Conklin, Deputy City Clerk City of Rock Falls

CITY OF ROCK FALLS

ORDINANCE NO.

ORDINANCE AUTHORIZING THE PUBLICATION OF NOTICE OF THE INVITATION TO BID FOR THE SALE OF REAL PROPERTY 614 3RD AVENUE, ROCK FALLS, IL 61071 PIN #11-28-436-020

ADOPTED BY THE

CITY COUNCIL

OF THE

CITY OF ROCK FALLS

THIS 5TH DAY OF JANUARY, 2021

Published in pamphlet form by authority of the City Council of the City of Rock Falls, Illinois, this 5th day of January, 2021.

ORDINANCE NO.

ORDINANCE AUTHORIZING THE PUBLICATION OF NOTICE OF THE INVITATION TO BID FOR THE SALE OF REAL PROPERTY 614 3RD AVENUE, ROCK FALLS, IL 61071 PIN #11-28-436-020

WHEREAS, pursuant to Section 11-76-1 of the Illinois Municipal Code (65 ILCS 5/1-1 et. seq.), the corporate authorities of a municipality may by ordinance authorize the sale of real property owned by the municipality; and

WHEREAS, the City of Rock Falls, Whiteside County, Illinois (the "City") holds fee simple title to the real property commonly known as 614 3rd Avenue, Rock Falls, Illinois 61071, and being more particularly described on Exhibit A, attached hereto (the "Real Property"); and

WHEREAS, the Mayor and City Council of the City (collectively, the "Corporate Authorities") have reviewed the needs of the City with reference to the Real Property and has made a careful study of said needs; and

WHEREAS, the Corporate Authorities are of the opinion that the Real Property is no longer necessary, appropriate, required for the use of, profitable to, or in the best interests of the City; and

WHEREAS, the Corporate Authorities have determined that it is in the best interests of the City that the Real Property be sold.

NOW, THEREFORE, BE IT ORDAINED, by the Mayor and City Council of the City of Rock Falls, Whiteside County, Illinois as follows:

SECTION 1: The preambles to this Ordinance are true and correct and are hereby incorporated into this Section 1 as if more fully set forth herein.

SECTION 2: The City Clerk is directed to publish in the Sauk Valley News, a daily newspaper published within the City, a notice in the form as shown on <u>Exhibit B</u>, attached hereto, at least once a week for three (3) successive weeks, with the first publication to be not less than thirty (30) days before January 5, 2021, seeking and advertising bids for the purchase of the Real Property. The notice shall state that all bids be submitted to the City Clerk's Office and that said bids will be accepted from the date of publication until 2:00 P.M. on January 5, 2021. All bids will be made in the form as required and specified in the notice. All of the terms and conditions of the notice shall apply to and govern the rights of the City with respect to bids so received.

SECTION 3: The bid opening shall be at a regular meeting of the City Council at City Hall, Rock Falls, Illinois at 6:30 p.m. on January 5, 2021. A formal real estate contract shall be executed by the successful bidder at the time the Corporate Authorities award the bid to the bid deemed to be in the best interests of the City. The real estate contract shall then be signed by the

Mayor and City Clerk, the form of which contract will be available to bidders prior to the submission of bids.

SECTION 4: The Real Property is currently a vacant lot zoned R-2 under the City's Zoning Ordinance. The successful bidder shall agree to accept the Real Property in "as-is" condition. The City expressly disclaims any warranties, express or implied, relating in any way to the Real Property, including but not limited to any warranty relating to the environmental condition of the Real Property.

SECTION 5: The sale shall be subject to final approval of the price and other contract terms by the Corporate Authorities and shall not be completed and consummated without its approval.

SECTION 6: The Corporate Authorities reserve the right to reject any and all bids and to waive any and all informalities or irregularities in the bidding.

SECTION 7: The Corporate Authorities find that the customary practice of requiring a first and second reading of ordinances is not applicable or necessary in this case, and that this Ordinance shall become effective upon its passage.

SECTION 8: If any section, paragraph, or provision of this Ordinance shall be held to be invalid or unenforceable for any reason, the invalidity or unenforceability of such section, paragraph, or provision shall not affect any of the remaining provisions of this Ordinance.

SECTION 9: All ordinances, resolutions, motions, or parts thereof in conflict herewith and the same are hereby repealed.

SECTION 11: This Ordinance shall be in full force and effect upon its adoption, approval, and publication as required by law.

Approved this 17th day of November, 2020.

Mayor

ATTEST:

City Clerk

AYE	NAY	
<u></u>		
		;

EXHIBIT A

PROPERTY LOCATED AT: 614 3rd Avenue, Rock Falls, IL 61071

The North Half of Lot 8 in Block 25 in A.L. Merrill's Subdivision of the Southeast Quarter of Section 28, Township 21 North, Range 7 East of the 4th P.M., Situated in the County of Whiteside and the State of Illinois.

Commonly known as: 614 3rd Avenue, Rock Falls, IL 61071

R-2

PIN #11-28-436-020

TERMS OF SALE:

Cash sale only/As is condition

ZONING:

USE:

Residential (Vacant Lot)

EXHIBIT B

(attach public notice form)

NOTICE OF SALE

Of Property Owned by City of Rock Falls and Invitation to Bid Thereon

PLEASE TAKE NOTICE THAT the corporate authorities of the City of Rock Falls will receive individual sealed bids for the purchase, under the successful bid, of the fee simple interest in the following three described real properties:

The South Half of Lot 6 in Block 8 of Arey's Addition to the City of Rock Falls, Whiteside County, Illinois; according to the Plat thereof recorded October 30, 1952 in Plat Book 9, page 20.

Commonly known as: 710 Ave A, Rock Falls, Illinois 61071

PIN #11-27-310-015

which property is generally located at 710 ½ Avenue A, Rock Falls, IL 61071. The Property is vacant land and is zoned R-2 under the City's Zoning Ordinance.

Lot 12 in Block 1 in William F Flocks Subdivision of Section 33, Township 21 North, Range 7 East of the 4th P.M., Situated in the County of Whiteside and the State of Illinois.

Commonly known as: 614 3rd Avenue, Rock Falls, Illinois 61071

PIN #11-28-436-020

which property is generally located at 614 3rd Avenue, Rock Falls, IL 61071. The Property is vacant land and is zoned R-2 under the City's Zoning Ordinance.

Lot 12 in Block 1 in William F Flocks Subdivision of Section 33, Township 21 North, Range 7 East of the 4th P.M., Situated in the County of Whiteside and the State of Illinois.

Commonly known as: 1015 9th Avenue, Rock Falls, Illinois 61071

PIN #11-33-128-008

which property is generally located at 1015 9th Avenue, Rock Falls, IL 61071. The Property is vacant land and is zoned R-2 under the City's Zoning Ordinance.

Sealed bids for the purchase of the aforesaid interest in the Properties are hereby invited and will be received by the Rock Falls at the City of Rock Falls Business Office, 603 West 10th Street, Rock Falls, Illinois, 61071 between the hours of 8:00 A.M. and 5:00 P.M., and until 2:00 P.M. on the date specified for the opening of bids. Said proposals shall be addressed to:

City of Rock Falls Business Office 603 West 10th Street Rock Falls, IL 61071

and shall bear the legend "PROPOSAL - SALE OF REAL ESTATE" and the name and address of the bidder.

All bids received will be publicly opened and read aloud on January 5, 2021 at the regularly scheduled Rock Falls City Council meeting.

A contract may be awarded to the bid found to be in the best interests of the City of Rock Falls. The City reserves the right to reject any and all bids and to waive any informalities or irregularities in the bidding. The City further reserves the right to review and study any and all bids and to make a contract award within thirty (30) days after the bids have been opened and publicly read. All bids received shall be signed by the bidder, shall be in the form of the bid documents as provided for herein, and each such bid shall constitute an offer to the City to purchase the Property, which offer shall be irrevocable and remain open for a period of not less than thirty (30) days following the opening on January 5, 2021.

The contract awarded to the successful bidder, if any, requires payment in full at the date of closing. The contract further provides that the sale of the Property is on an "as is" basis with no warranties, express or implied, relating in any way to the Property. The City shall have no obligation under the contract to furnish the successful bidder with a commitment for title insurance showing merchantable title in the City. The successful bidder may elect to purchase such commitment and other title work as may be necessary to show merchantable title in the City prior to the closing date at his, her or its sole cost, including the costs of issuing an owner's policy. The successful bidder, if any, will be required to enter into the described contract with the City of Rock Falls. Nothing in this notice shall constitute a waiver or alteration of all or any portion of the described contract.

The property will be made available for public inspection by appointment only. To make an appointment for inspection contact the Rock Falls Building Department at 815-622-1108.

Copies of the bidding documents, including the contract for the purchase of the Property may be obtained at the office of the Building Official of the City of Rock Falls.